



# Regione Campania



## Provincia di Benevento

### Comuni di Pontelandolfo e Morcone

#### PROGETTO PER LA COSTRUZIONE DI UNA CENTRALE EOLICA PER LA PRODUZIONE DI ENERGIA ELETTRICA

IN LOCALITA': MONTE FORGIOSO - TOPPO MANGIALARDO - MONTICELLI DI PONTELANDOLFO  
TOPPO LUISI - MONTE ALTO DI MORCONE

Proponente:

## Eolica P.M. s.r.l.

Piazza del Grano n° 3 - 39100 Bolzano

Data:

30/11/2017

scala: -

#### PIANO PARTICELLARE GRAFICO E DESCRITTIVO DI ESPROPRIO

Estratti di mappa catastali (post operam)

elaborato

# I\_1.3

Il Progettista:


- Arch. Simone ORSI




Rev. n°	Data	Descrizione
00	30/04/2008	Progetto per n° 28 WTG e connessione alla R.T.N. a Pontelandolfo
01	gennaio 2011	Riduzione a n° 25 WTG e connessione alla R.T.N. a Pontelandolfo
02	10/05/2011	Riduzione a n° 18 WTG e connessione alla R.T.N. a Pontelandolfo
03	07/02/2013	Modifica modello WTG e aggiornamento del progetto definitivo
04	27/02/2014	Riduzione Layout a 15 WTG
05	25/08/2015	Errata corrige
06	30/11/2017	Eliminazione particelle da non includere nel Decreto di Esproprio

# PIANO PARTICELLARE GRAFICO


## LEGENDA




Aree di occupazione permanente



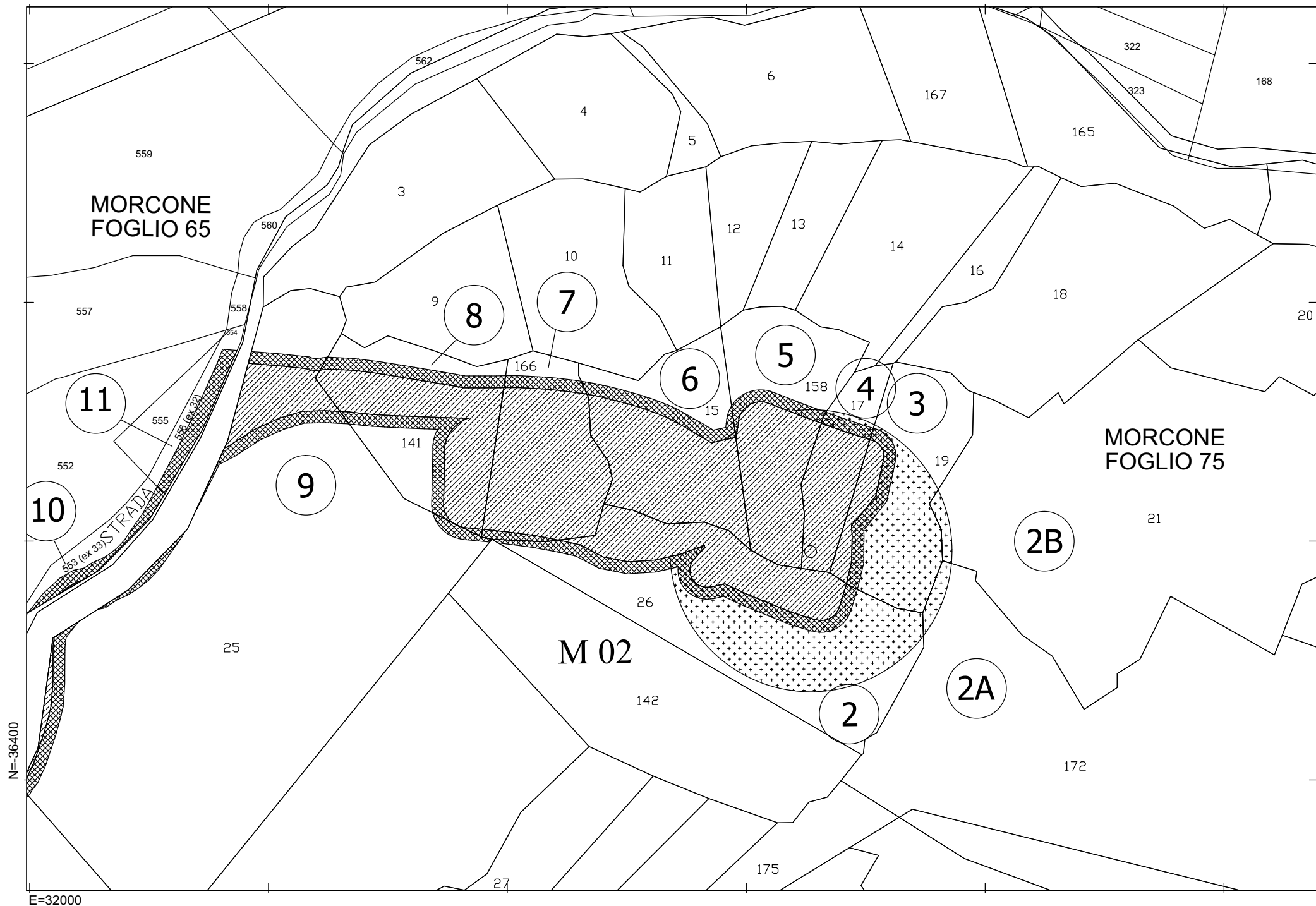
Aree di occupazione temporanea

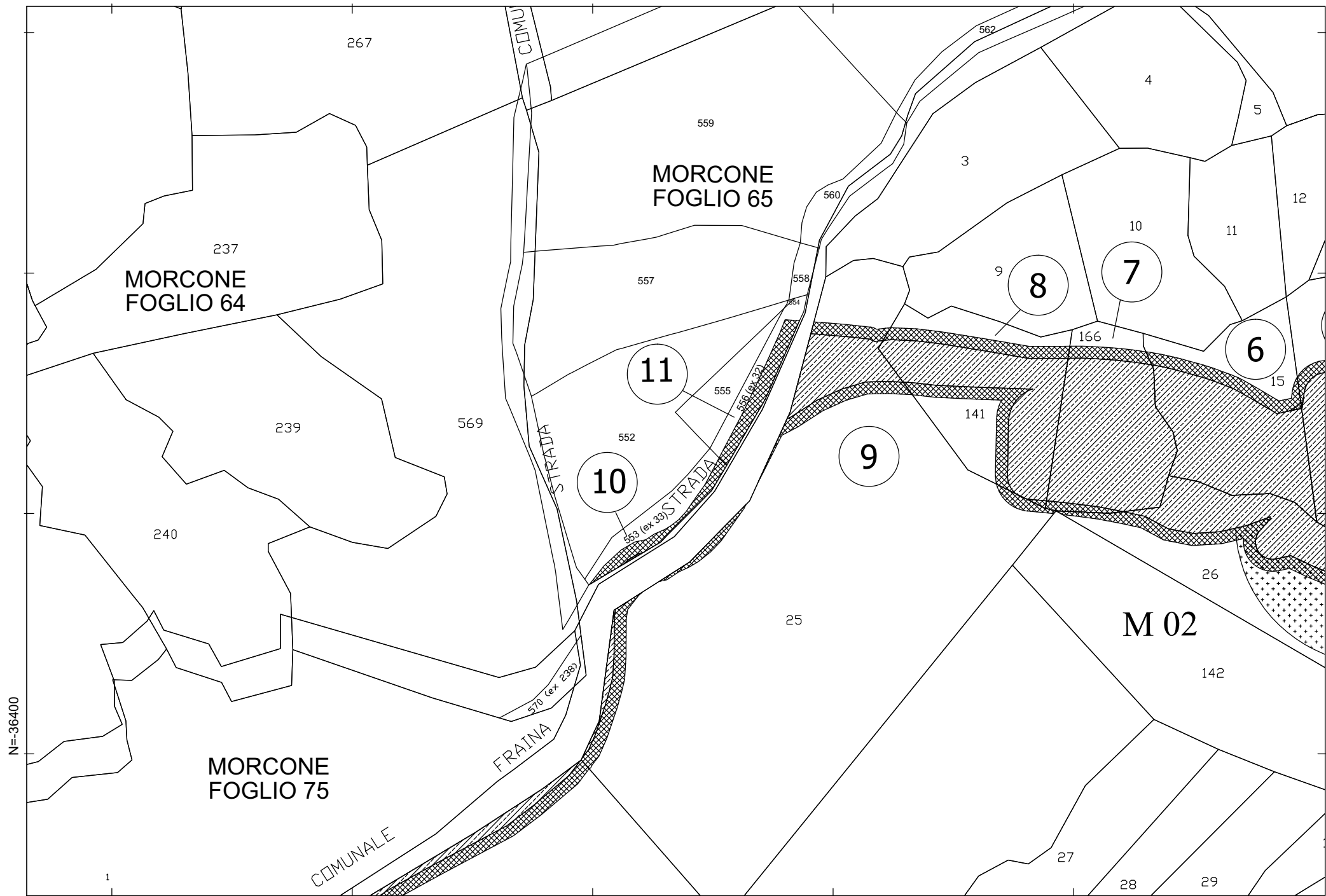


Aree di sorvolo



Servitù di elettrodotto





FRAINA

COMUNALE

14

49

143

19

~~18~~

159

161

162

163

20

20

22

MORCONE  
FOGLIO 75

(25)

(26)

24

24

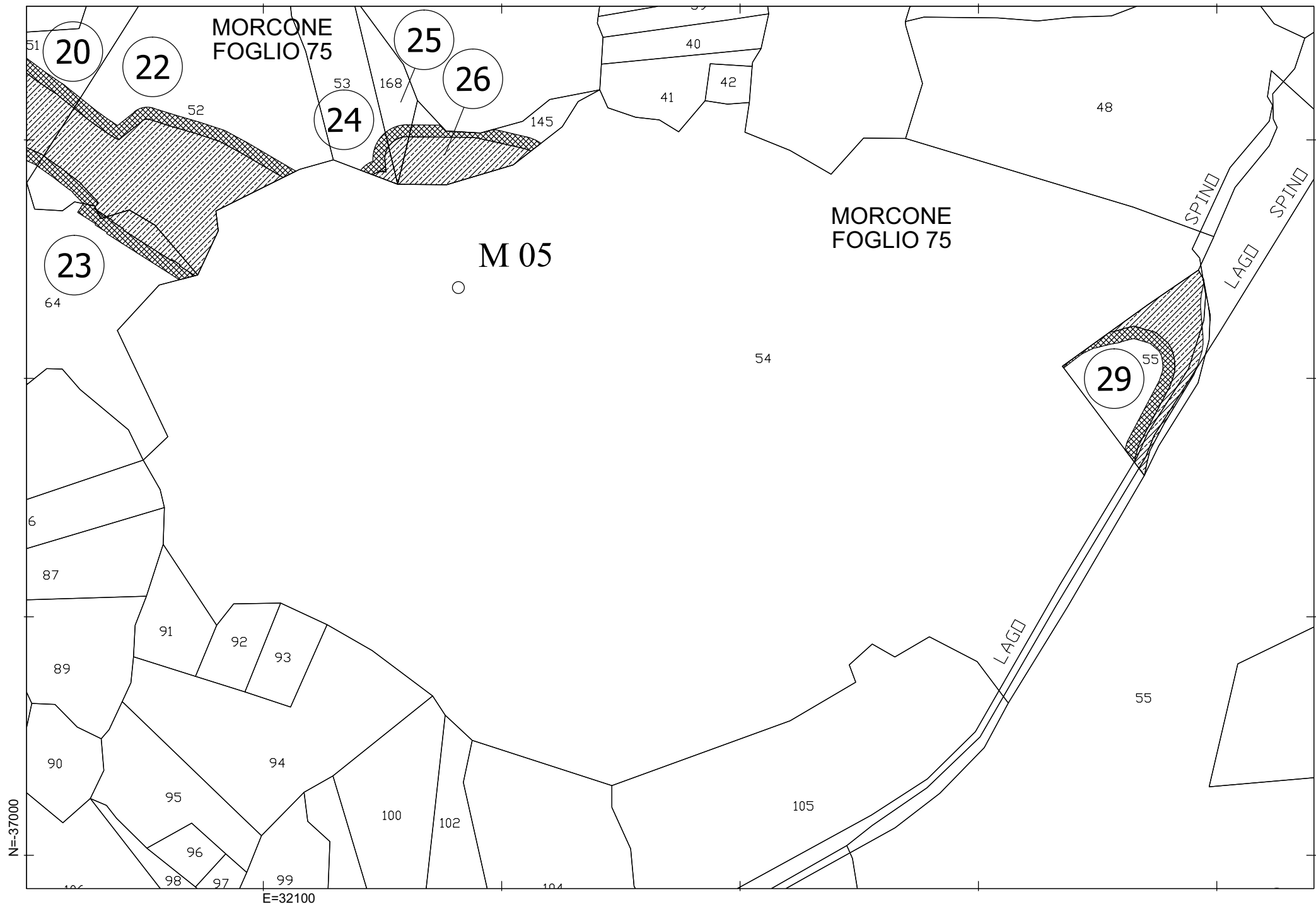
145

N=-36700

E=31800

fonte: <http://burc.regione.campania.it>

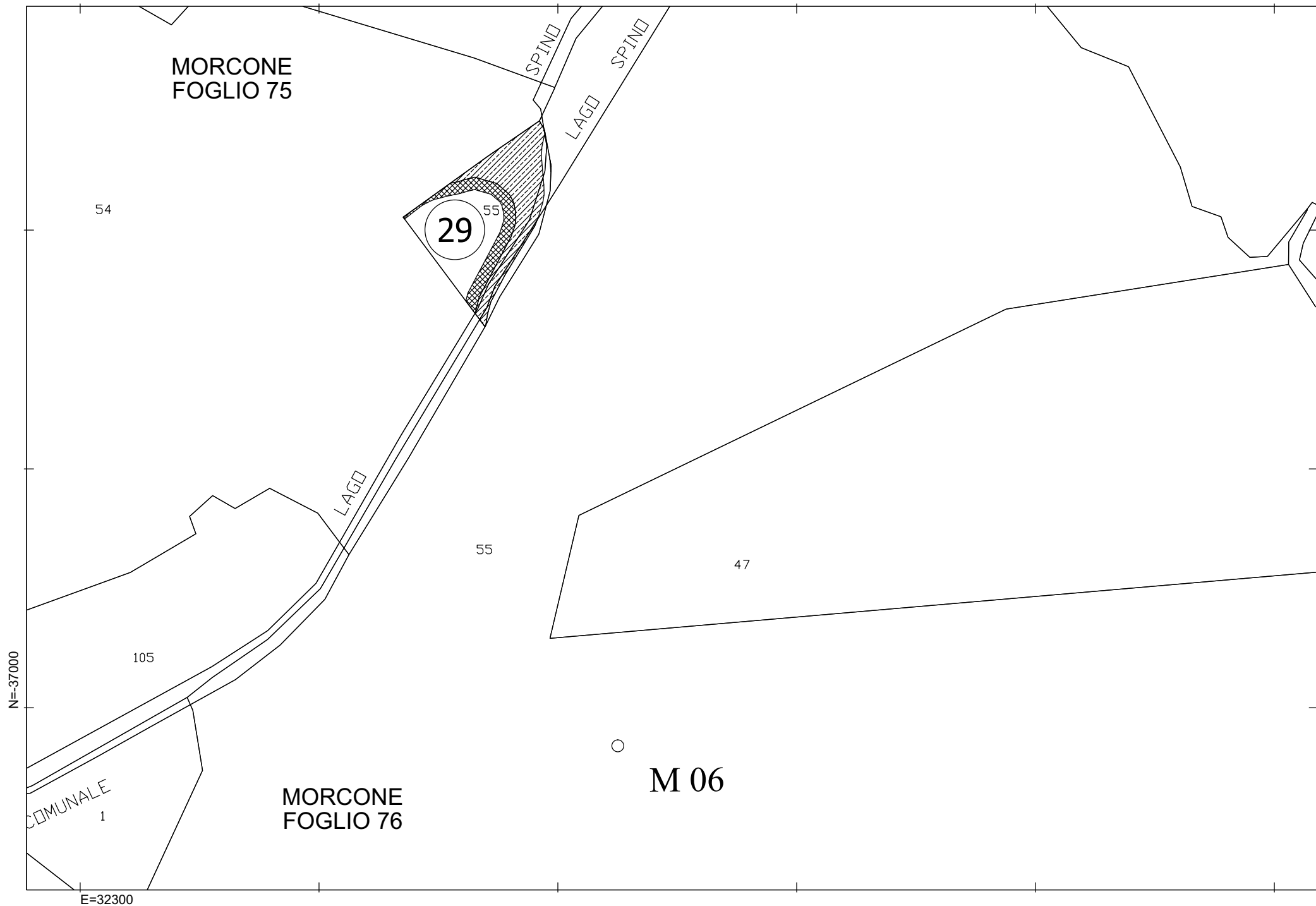
scala 1 : 2.000

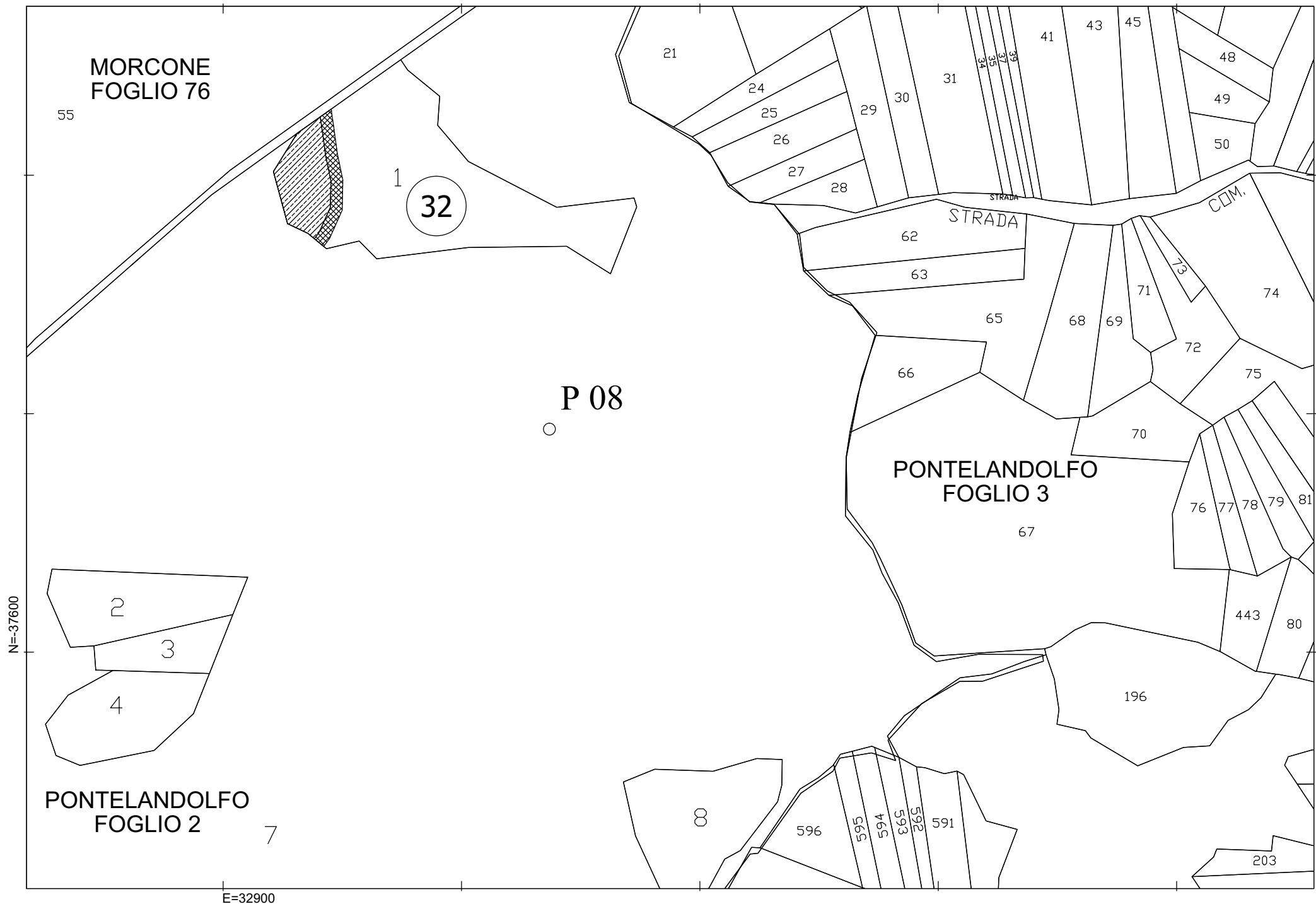


fonte: <http://Bucc.regione.campania.it>

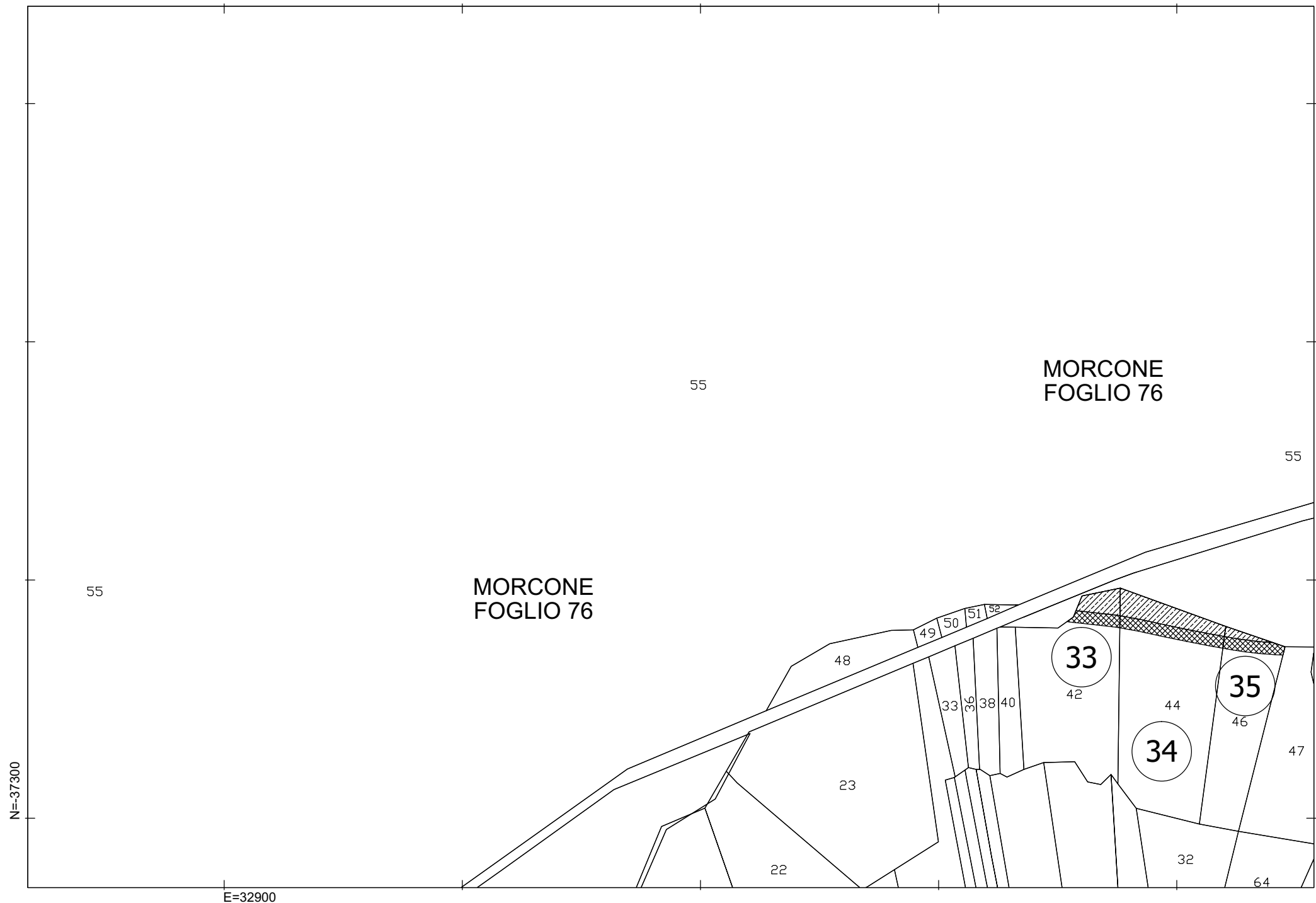


scala 1 : 2.000









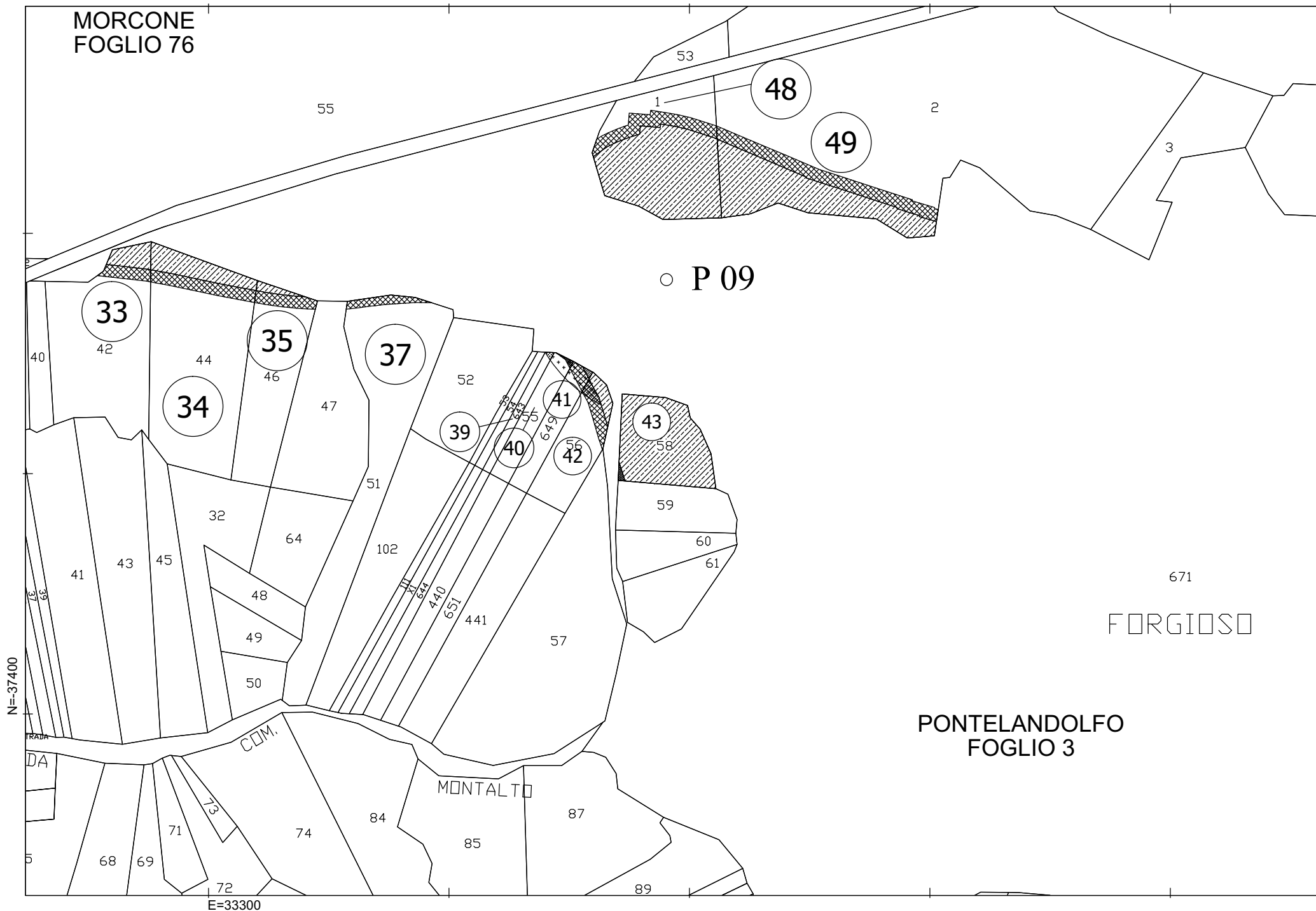
MORCONE  
FOGLIO 76

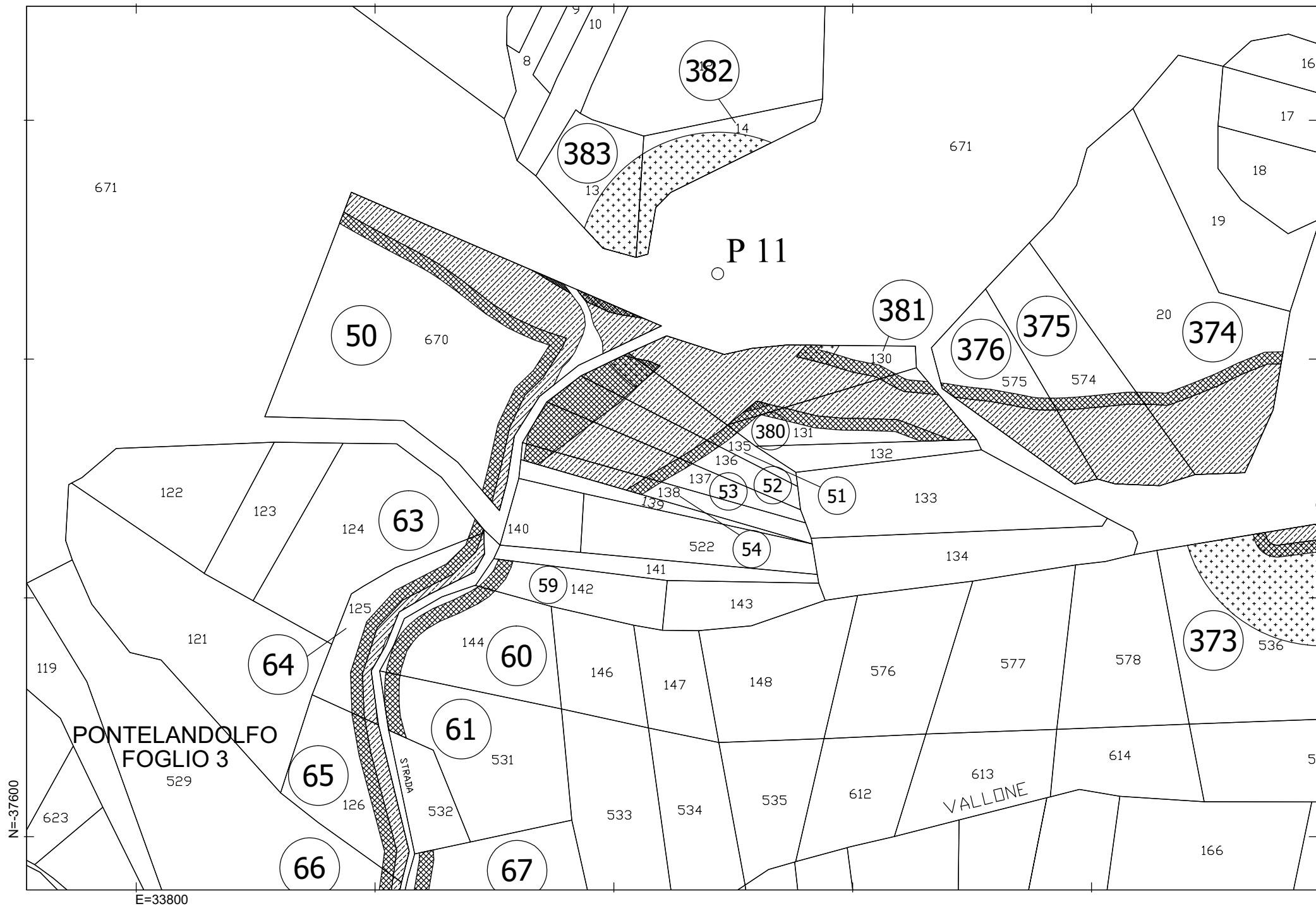
MORCONE  
FOGLIO 76

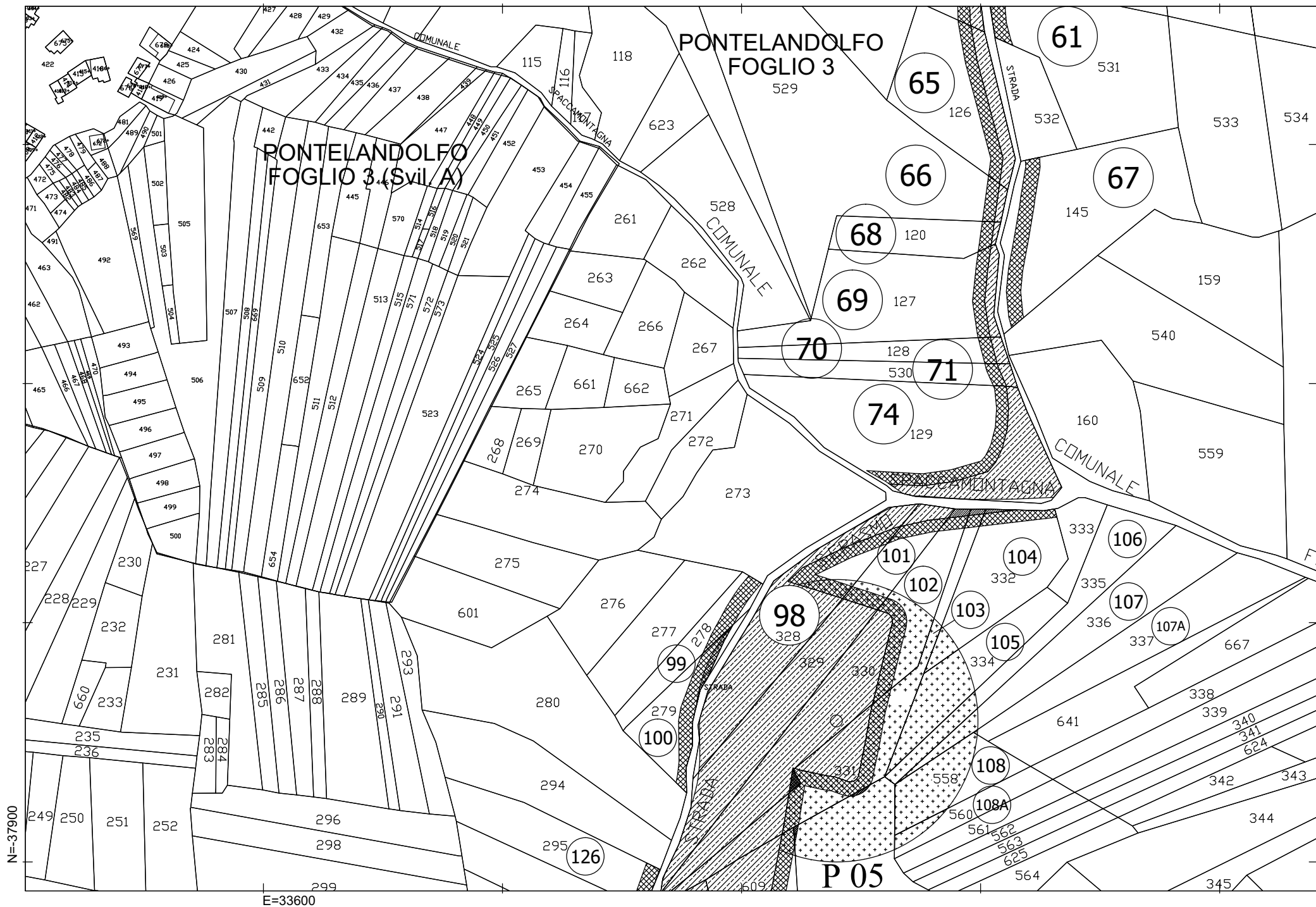
fonte: <http://burc.regione.campania.it>

scala 1 : 2.000

MORCONE  
FOGLIO 76







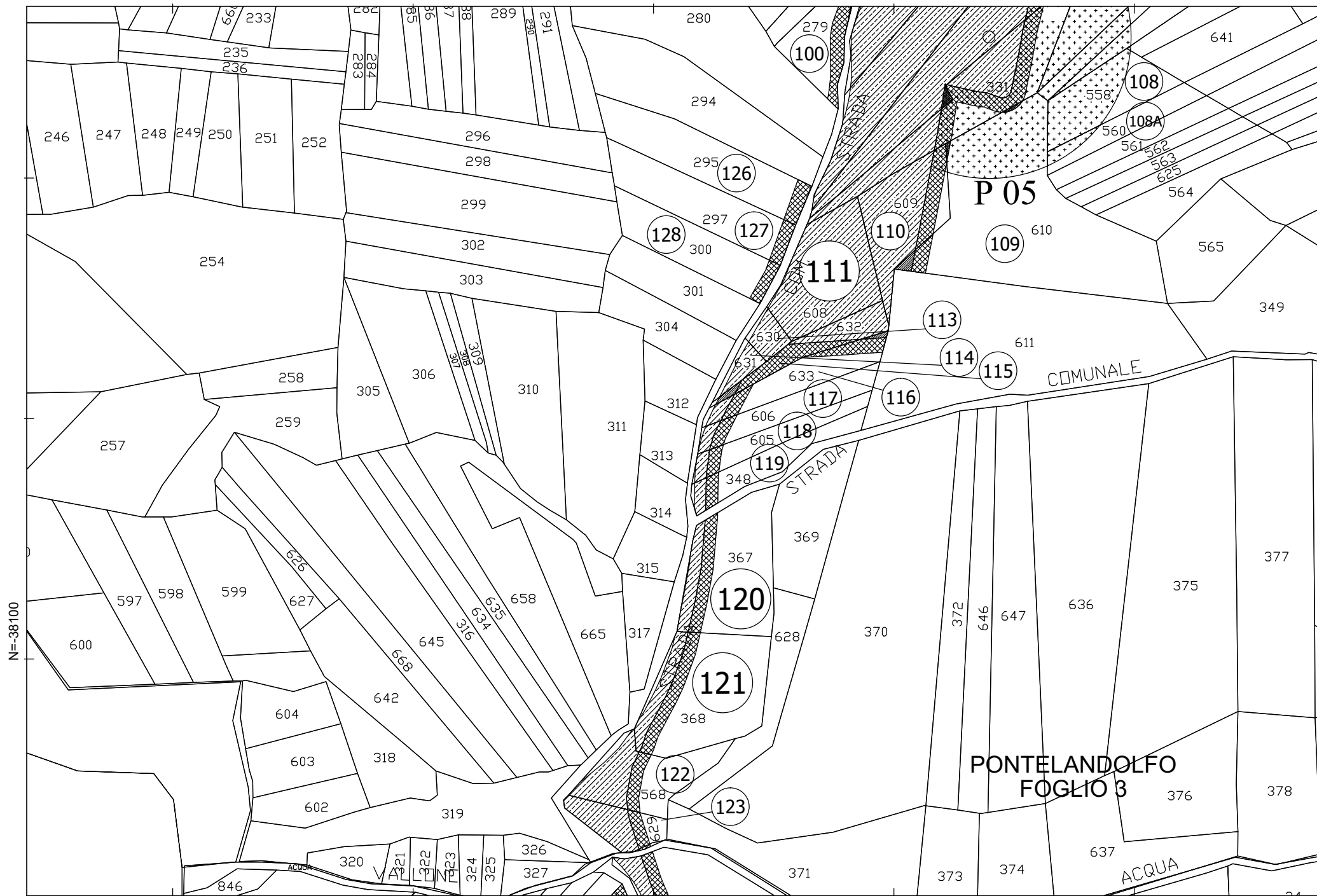
N=37900

E=33600

fonte: <http://burc.regione.campania.it>



scala 1 : 2.000



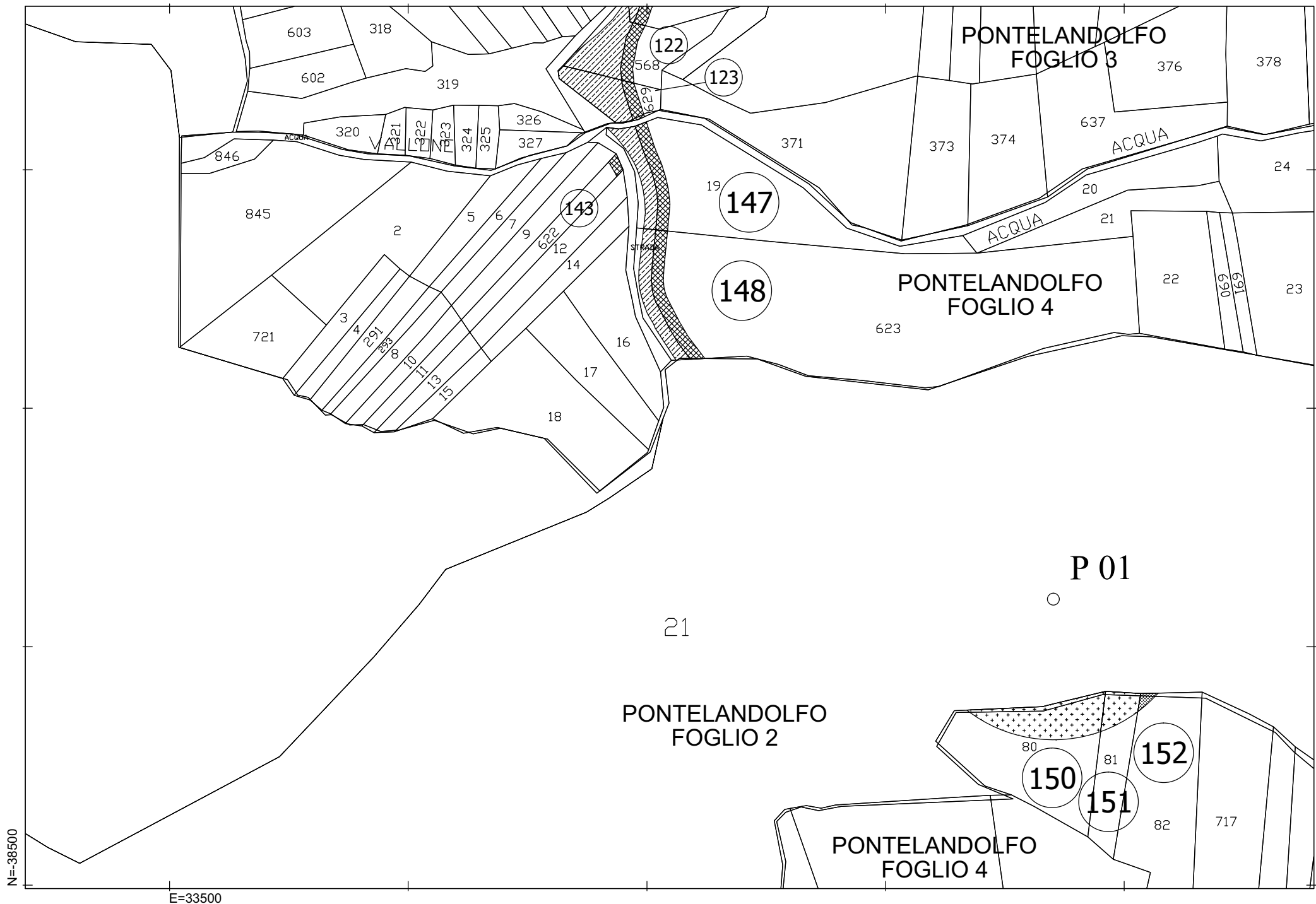
N=-38100

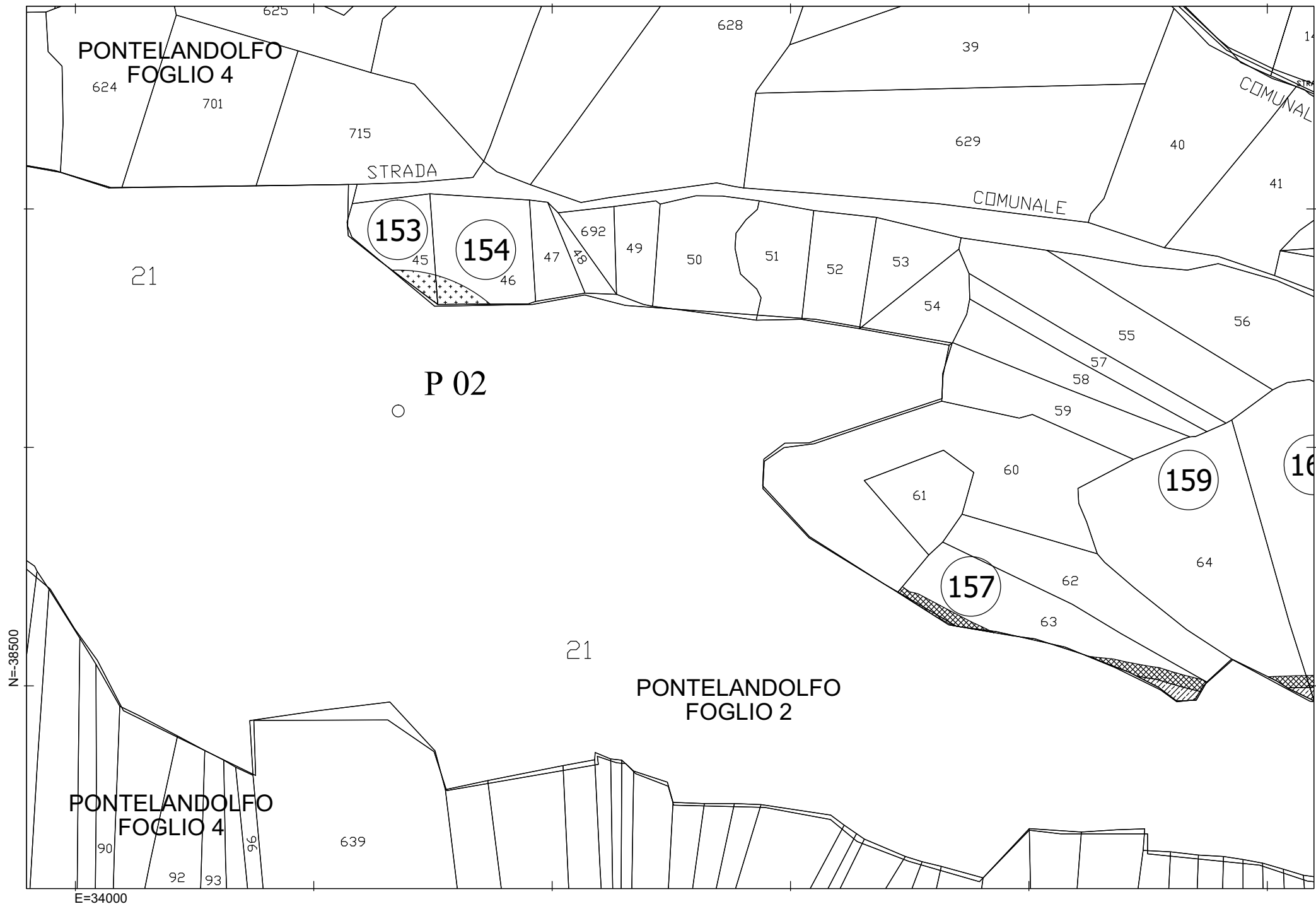
E=33500

fonte: <http://burc.regione.campania.it>



scala 1 : 2.000





N=38500

E=34000

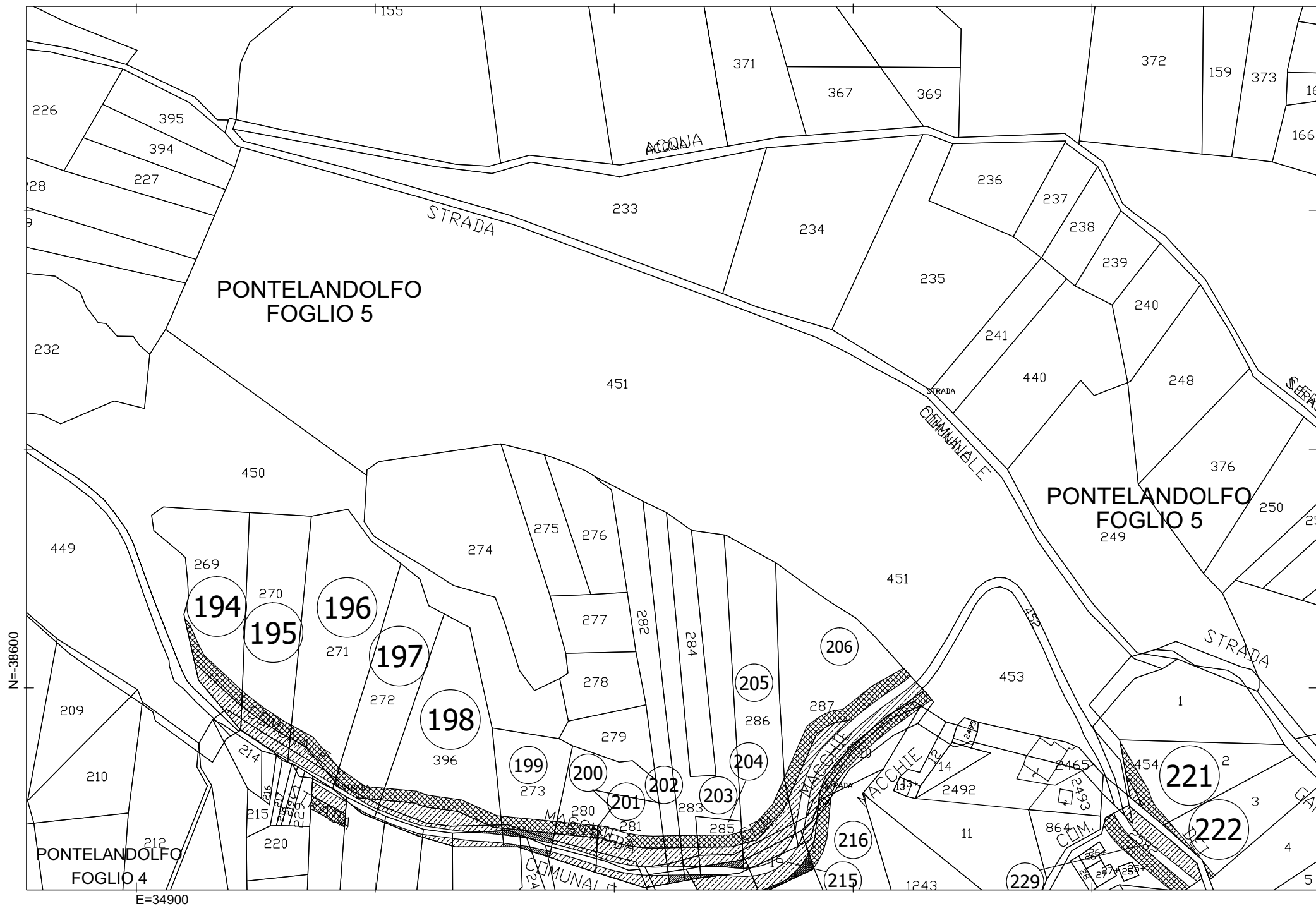
fonte: <http://burc.regione.campania.it>

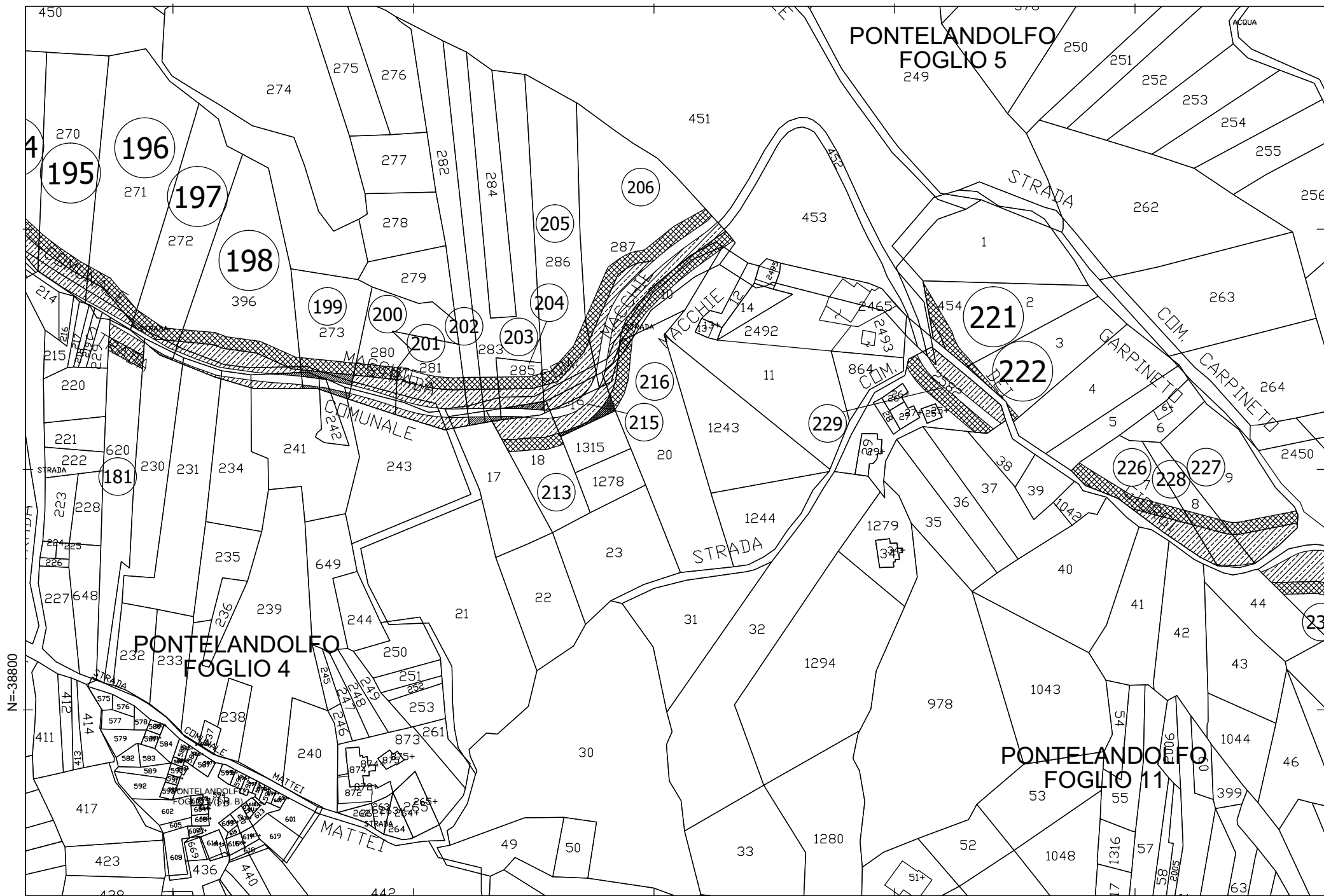


scala 1 : 2.000





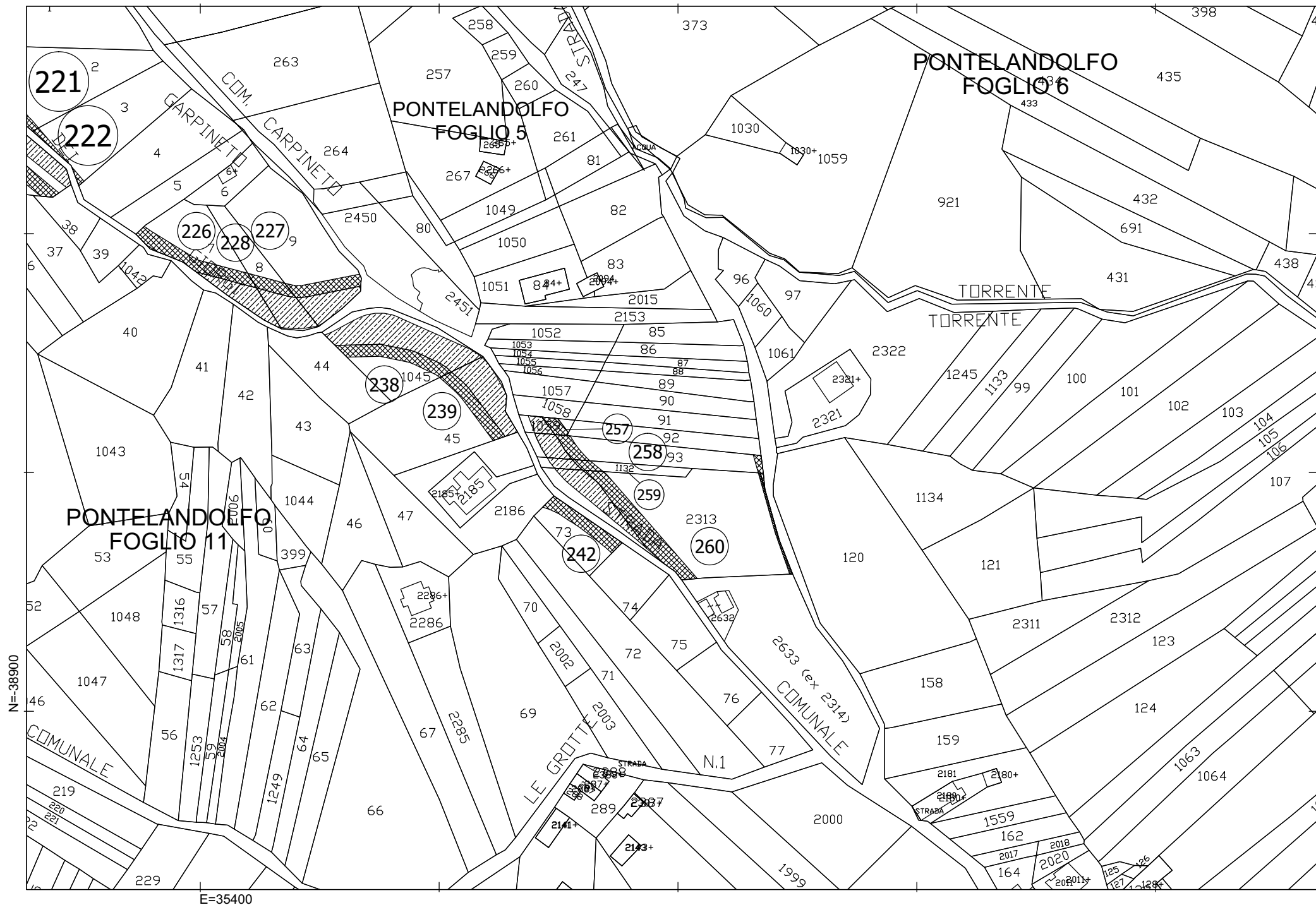




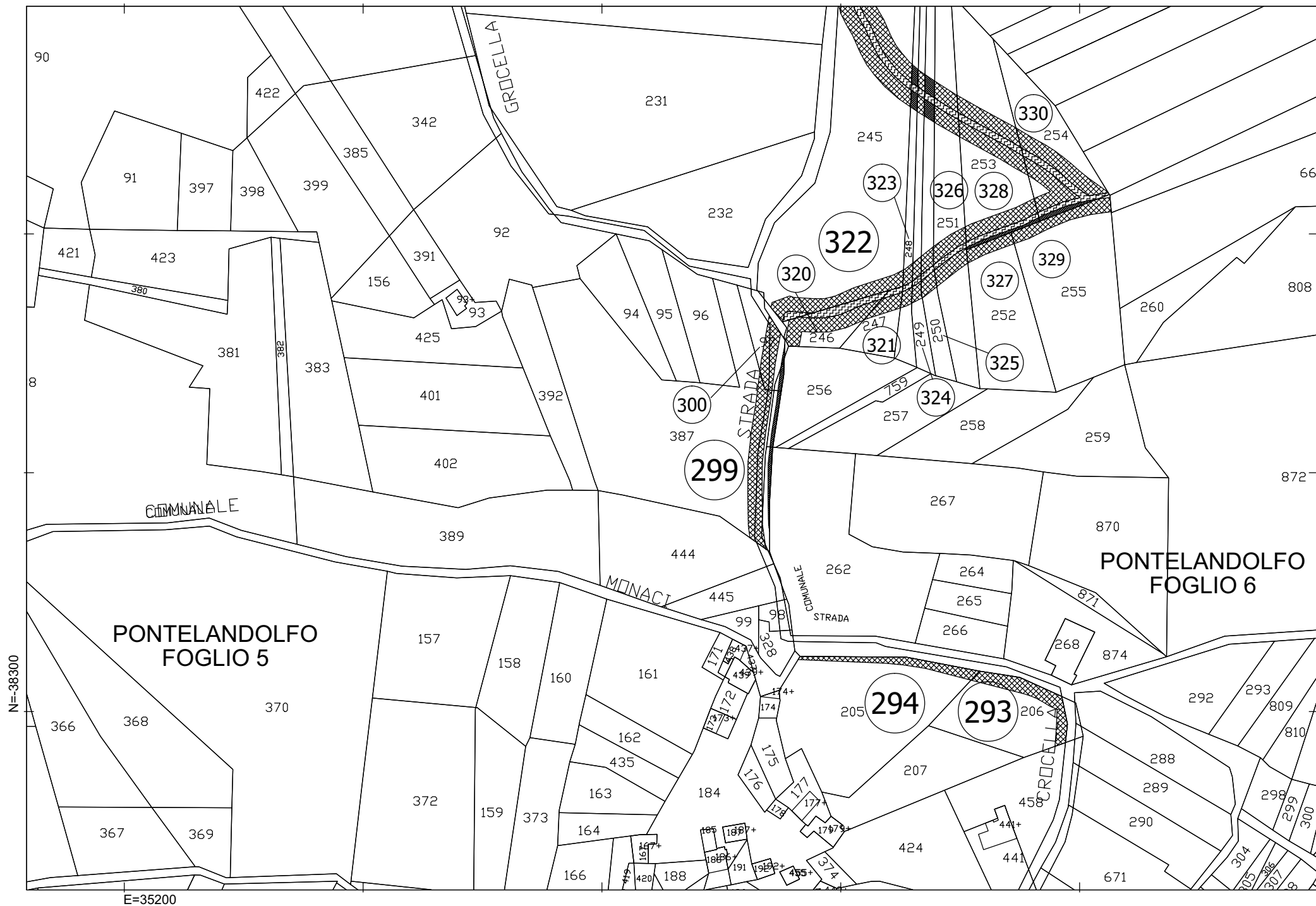
E=35000

fonte: <http://burc.regione.campania.it>

scala 1 : 2.000







N=38300

E=35200

fonte: <http://burc.regione.campania.it>



scala 1 : 2.000

PONTELANDOLFO  
FOGLIO 5

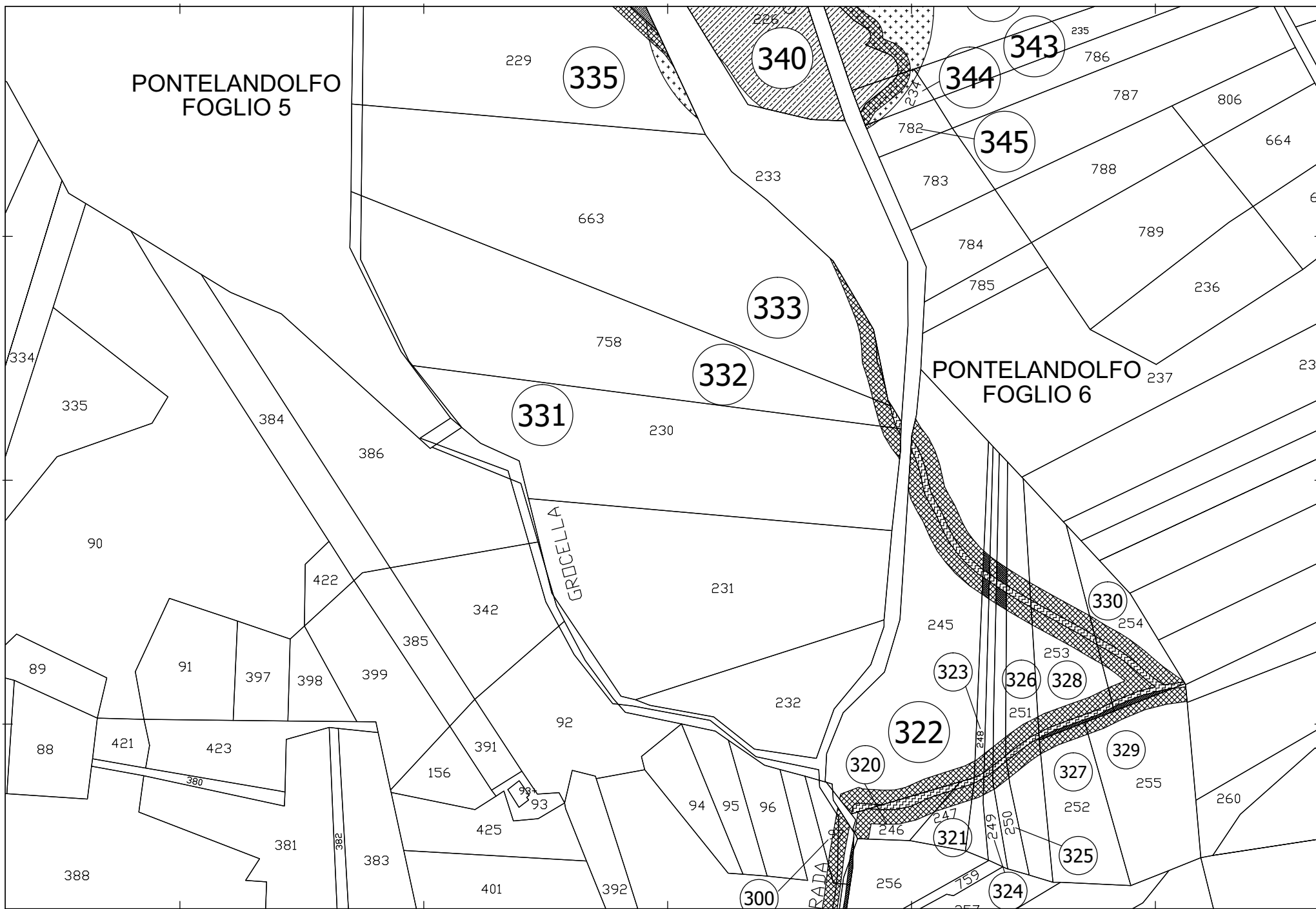
PONTELANDOLFO  
FOGLIO 6

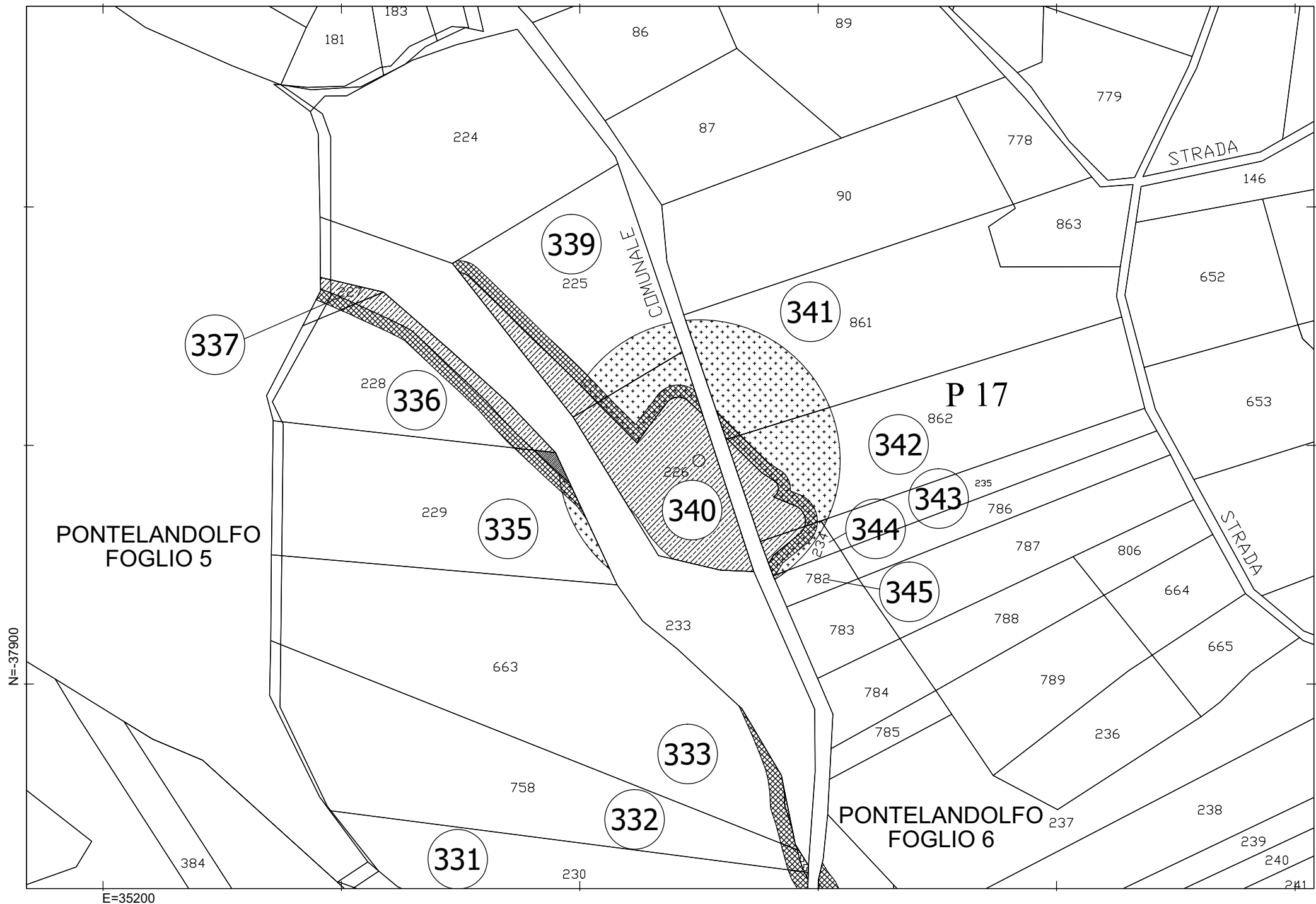
N=-38100

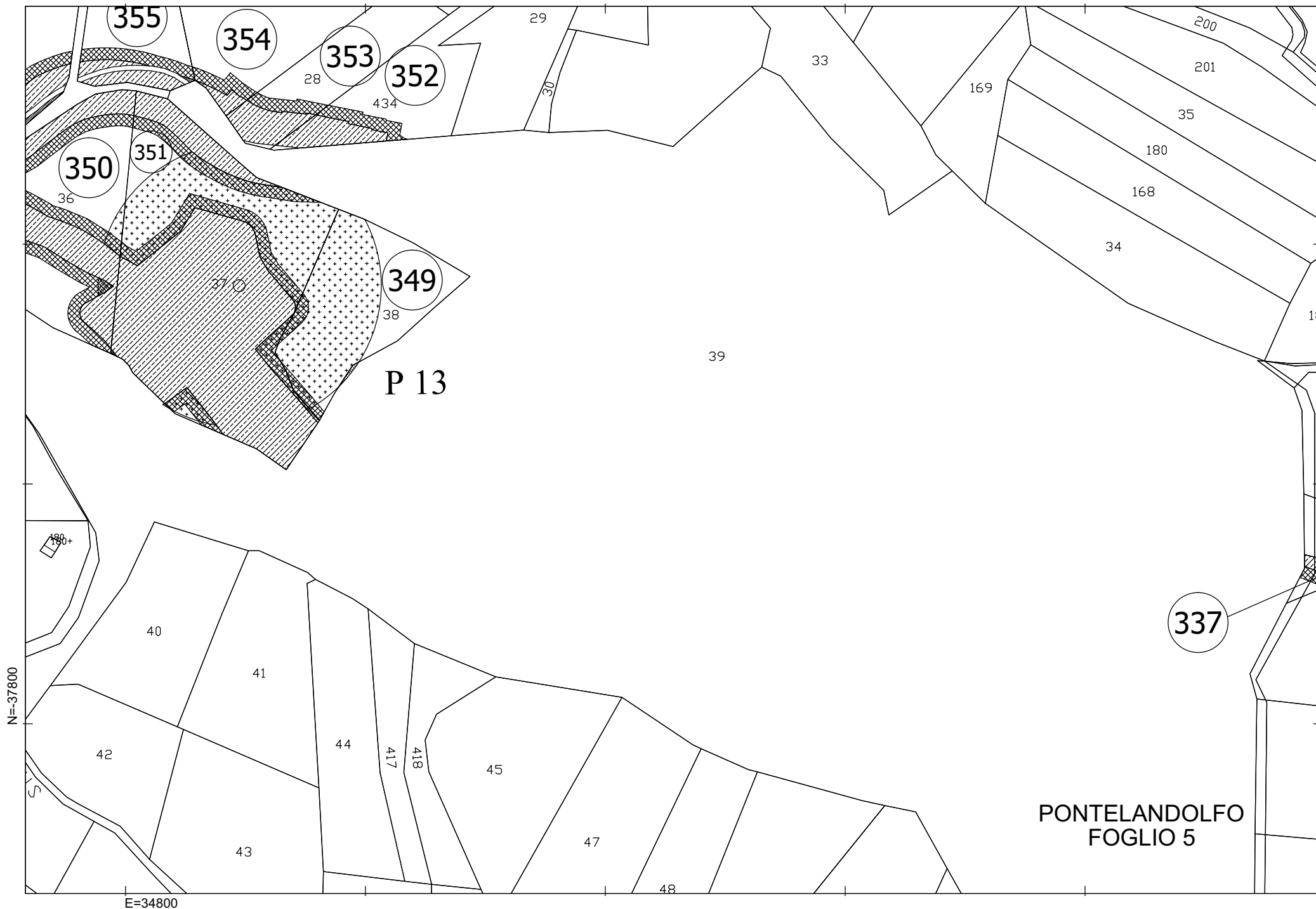
E=35200

fonte: <http://burc.regione.campania.it>

scala 1 : 2.000





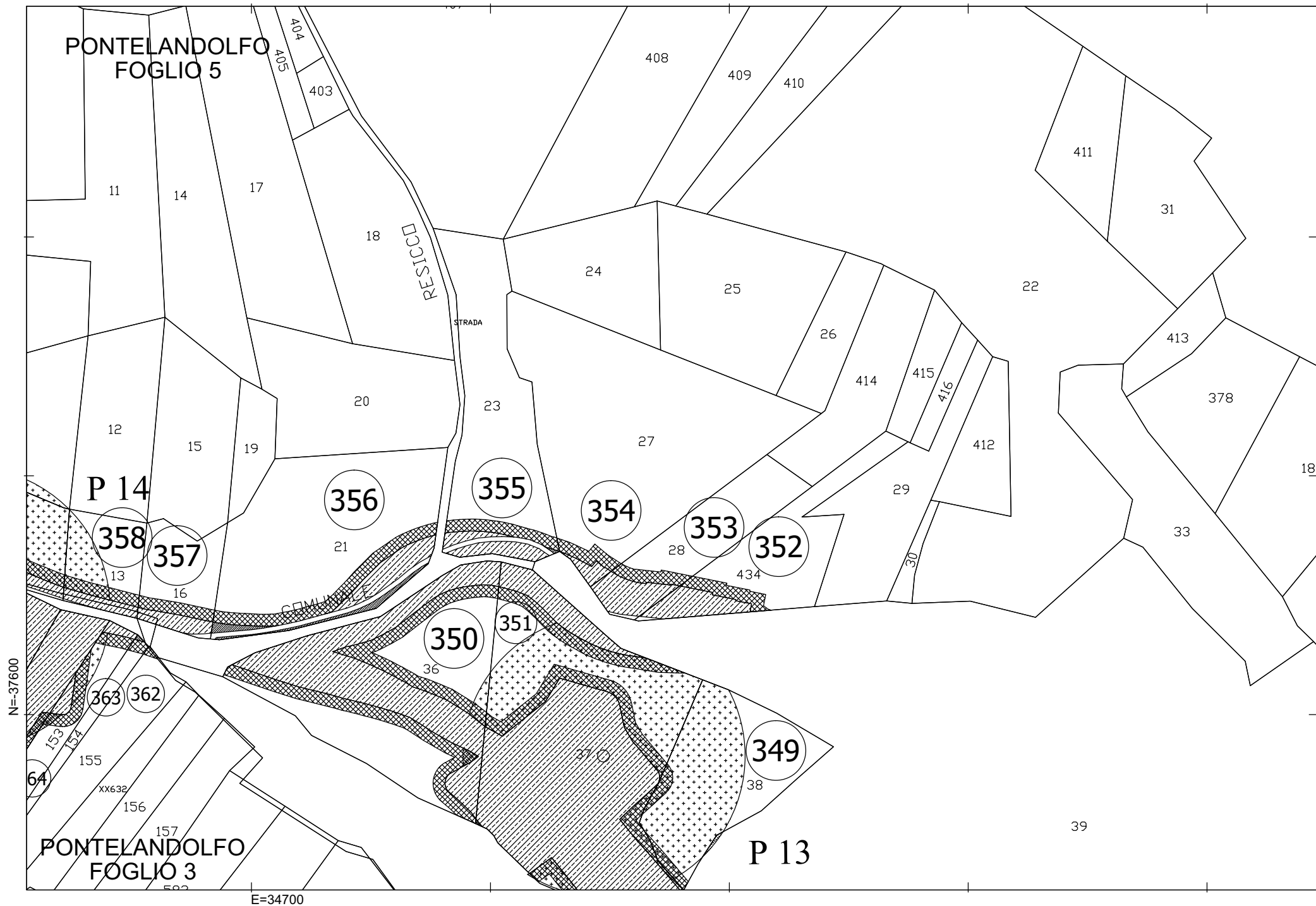


fonte: <http://burc.regione.campania.it>



scala 1 : 2.000



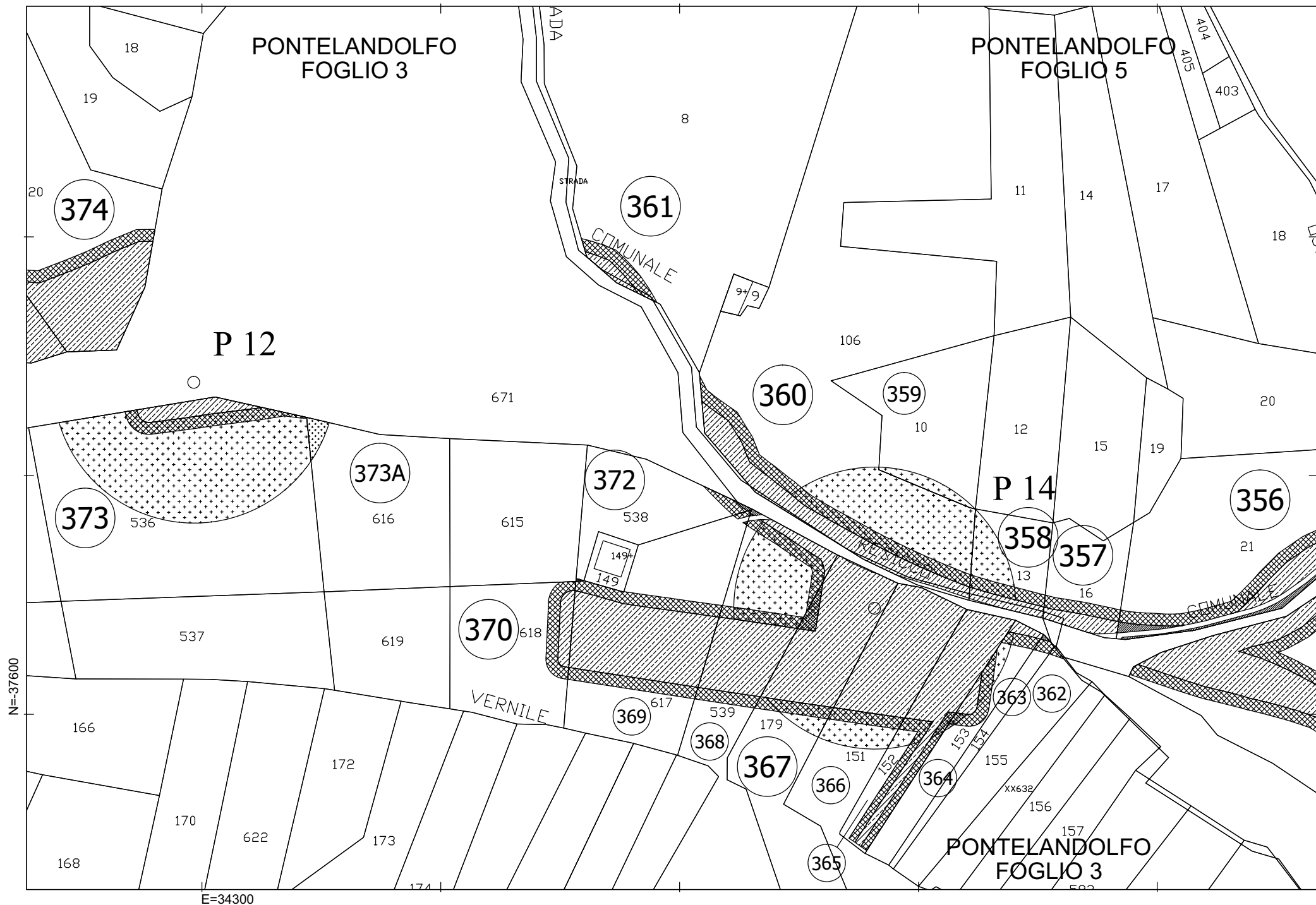


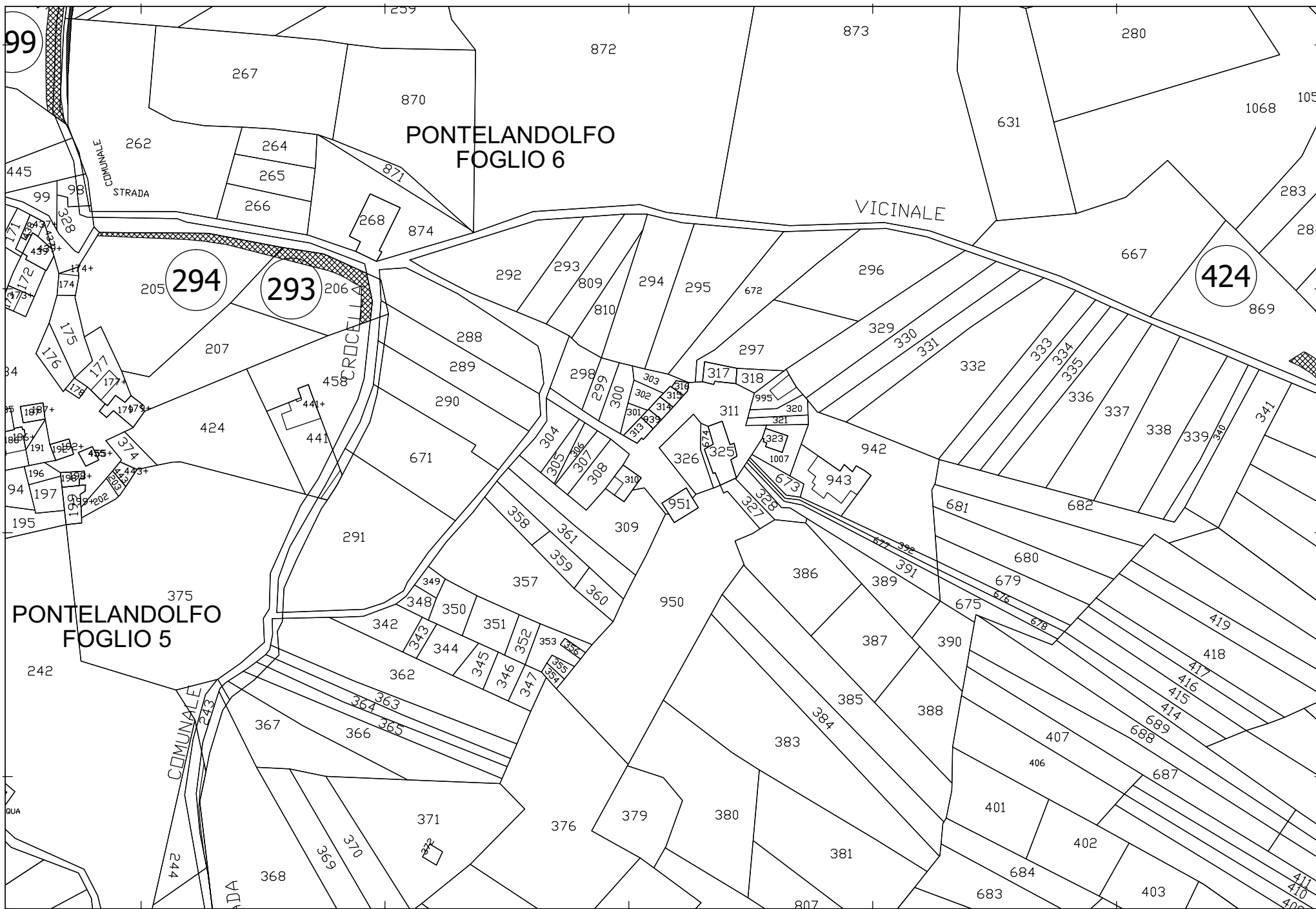
PONTELANDOLFO  
FOGLIO 5

P 14

PONTELANDOLFO  
FOGLIO 3

P 13





N=-38500

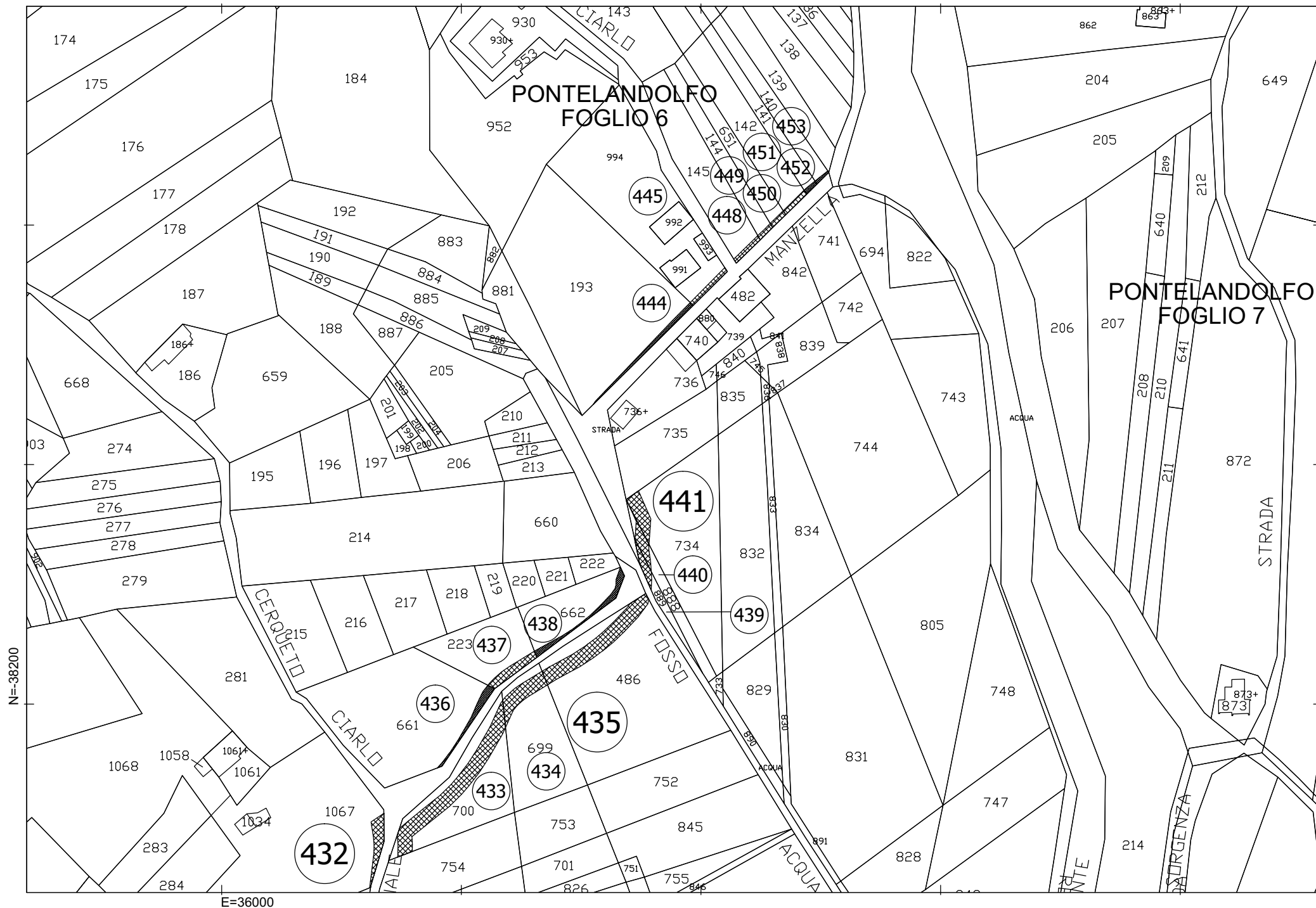
E=35500

fonte: <http://burc.regione.campania.it>



scala 1 : 2.000



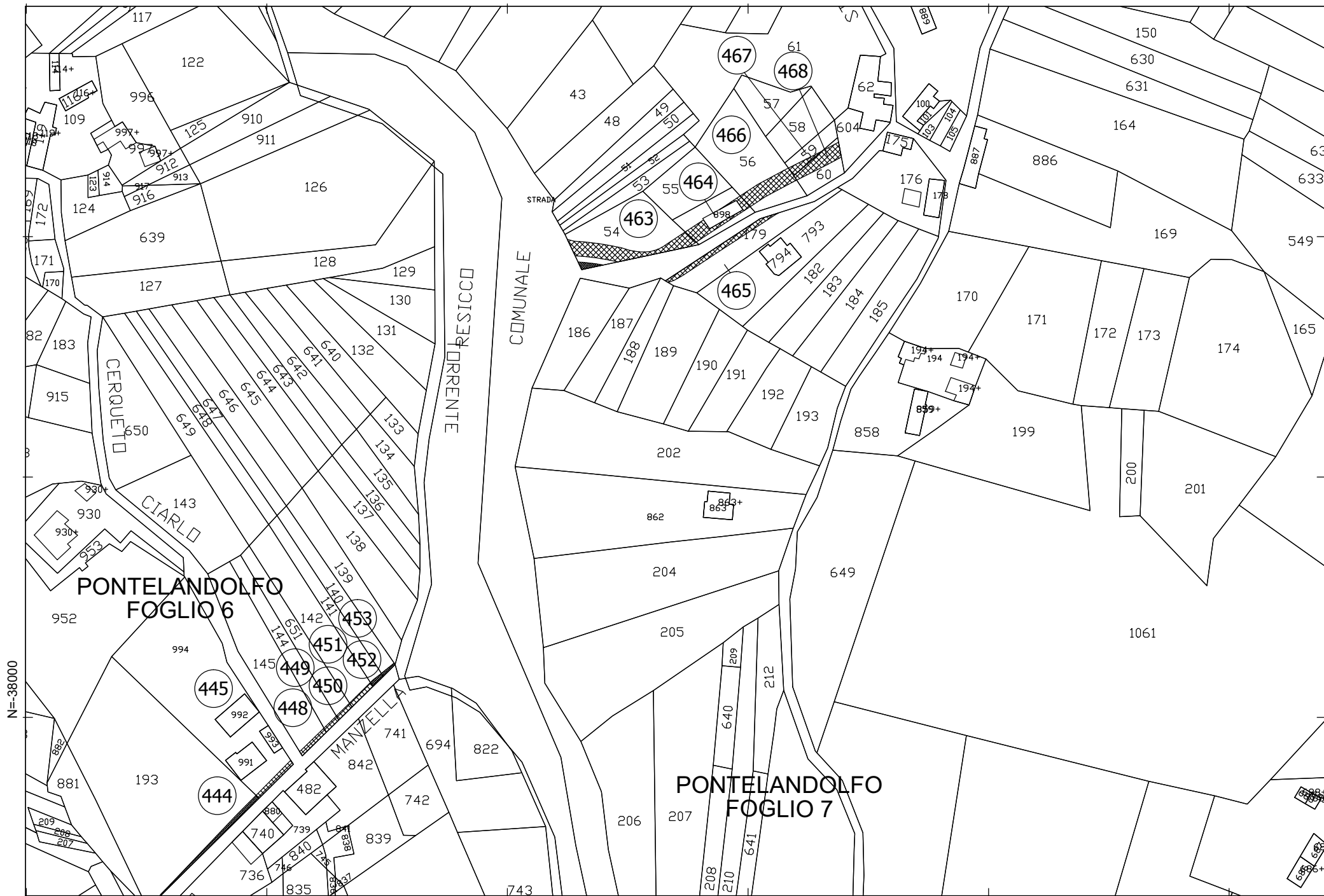


E=36000

fonte: <http://Birc.regione.campania.it>



scala 1 : 2.000



N=-38000

E=36100

fonte: <http://Buccione.campania.it>

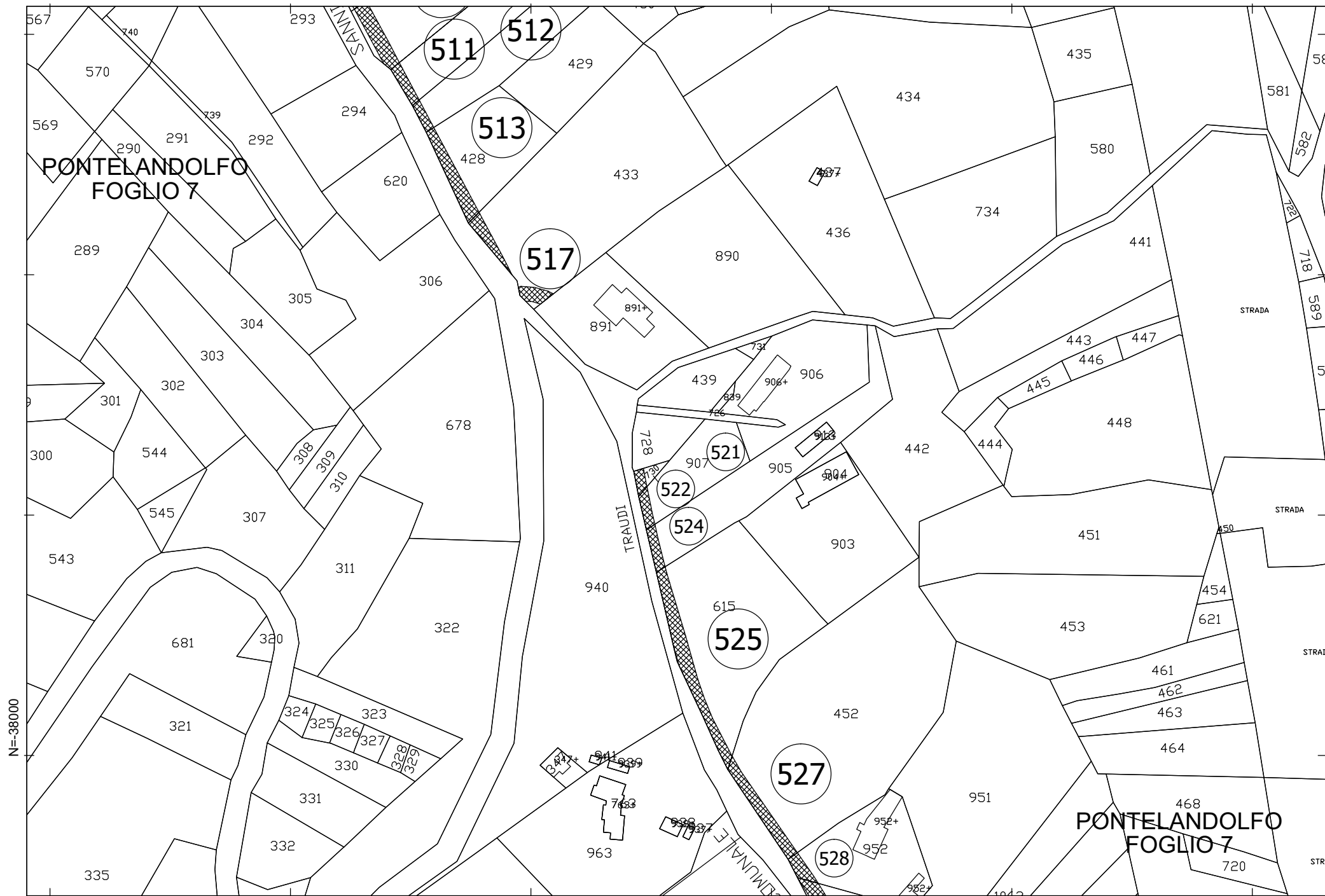


scala 1 : 2.000







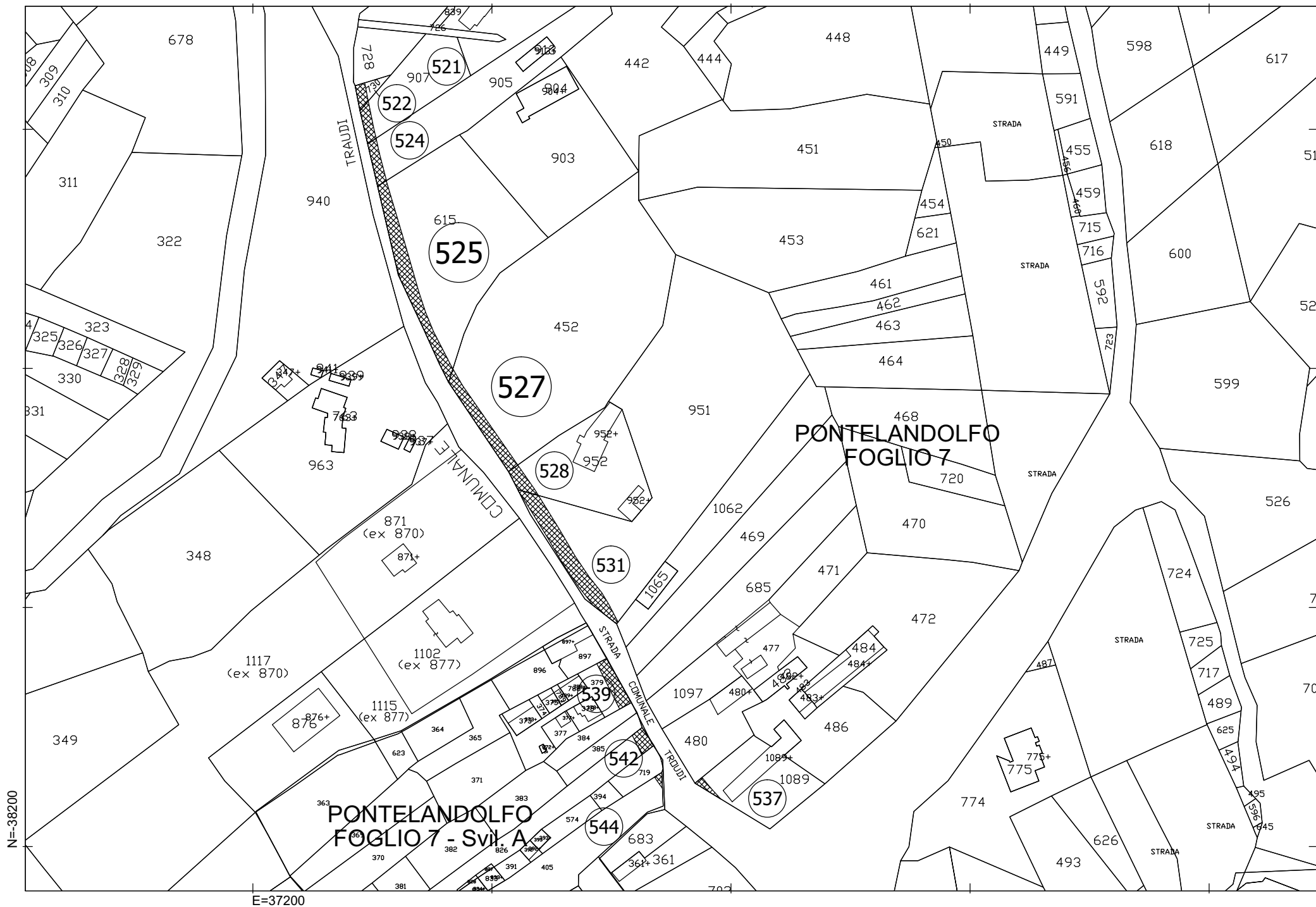


PONTELANDOLFO  
FOGLIO 7

PONTELANDOLFO  
FOGLIO 7

fonte: <http://Birc.regione.campania.it>

scala 1 : 2.000



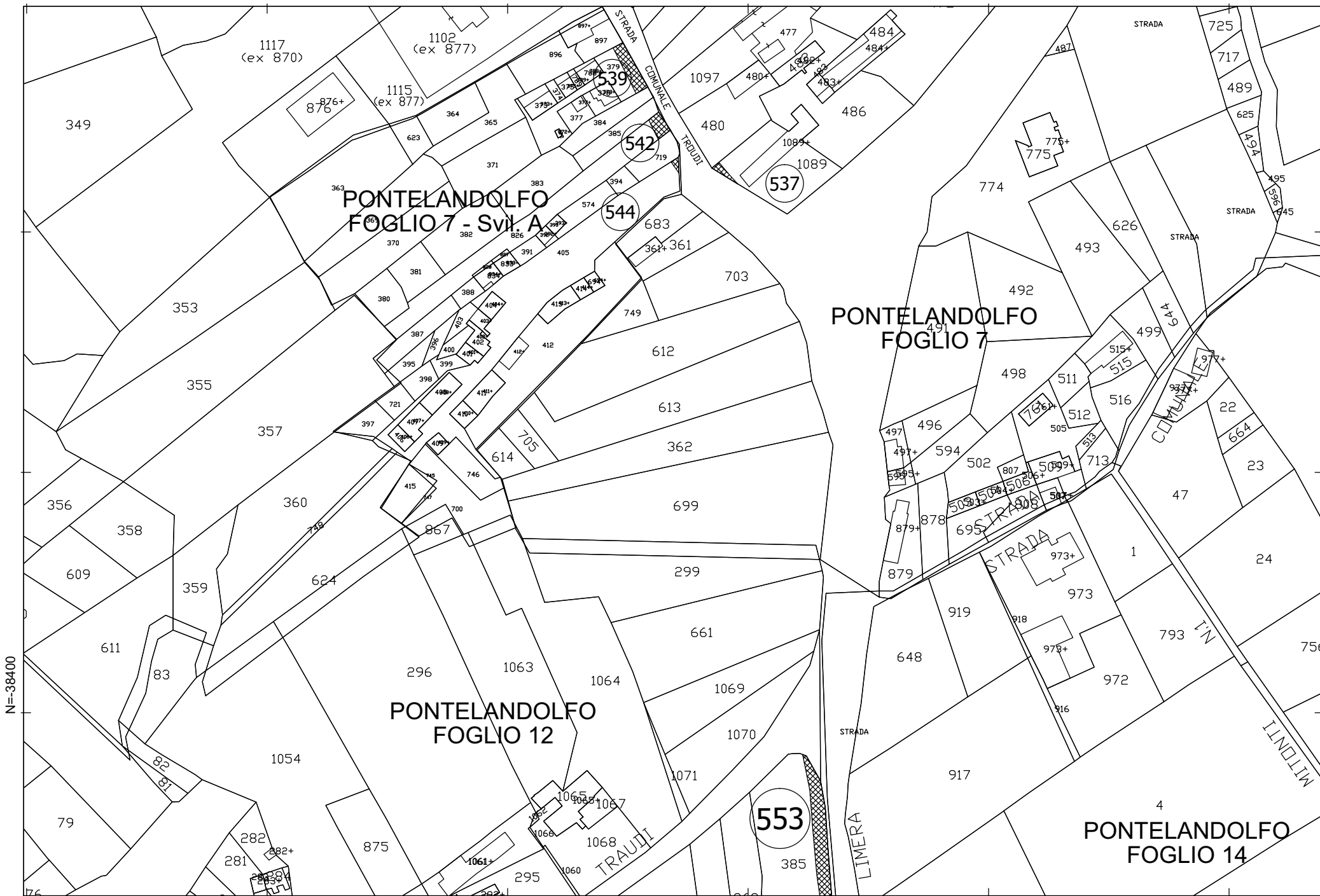
N=-38200

E=37200

fonte: <http://Birc.regione.campania.it>



scala 1 : 2.000

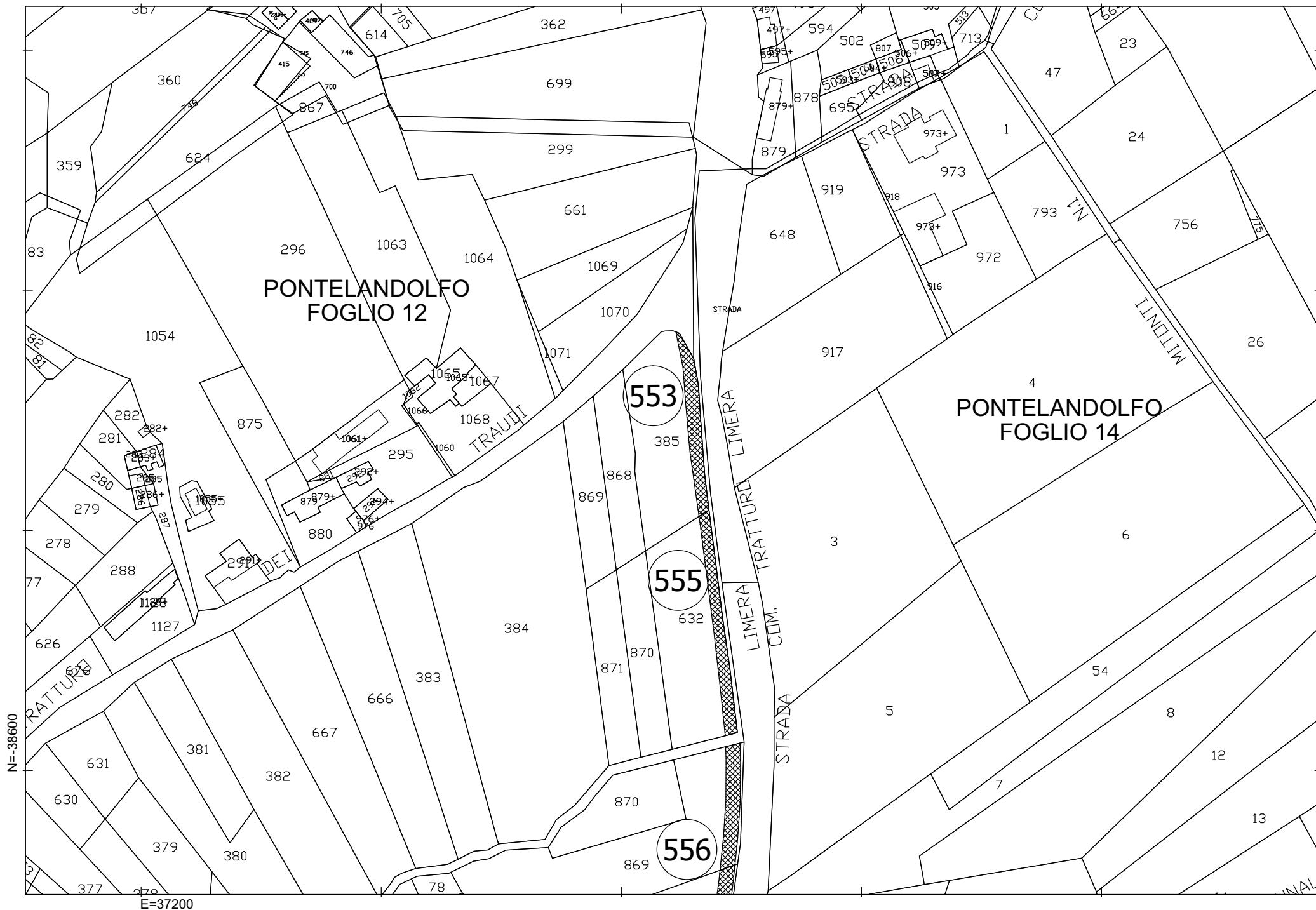


N=-38400

E=37100

fonte: <http://burc.regione.campania.it>

scala 1:2.000



E=37200

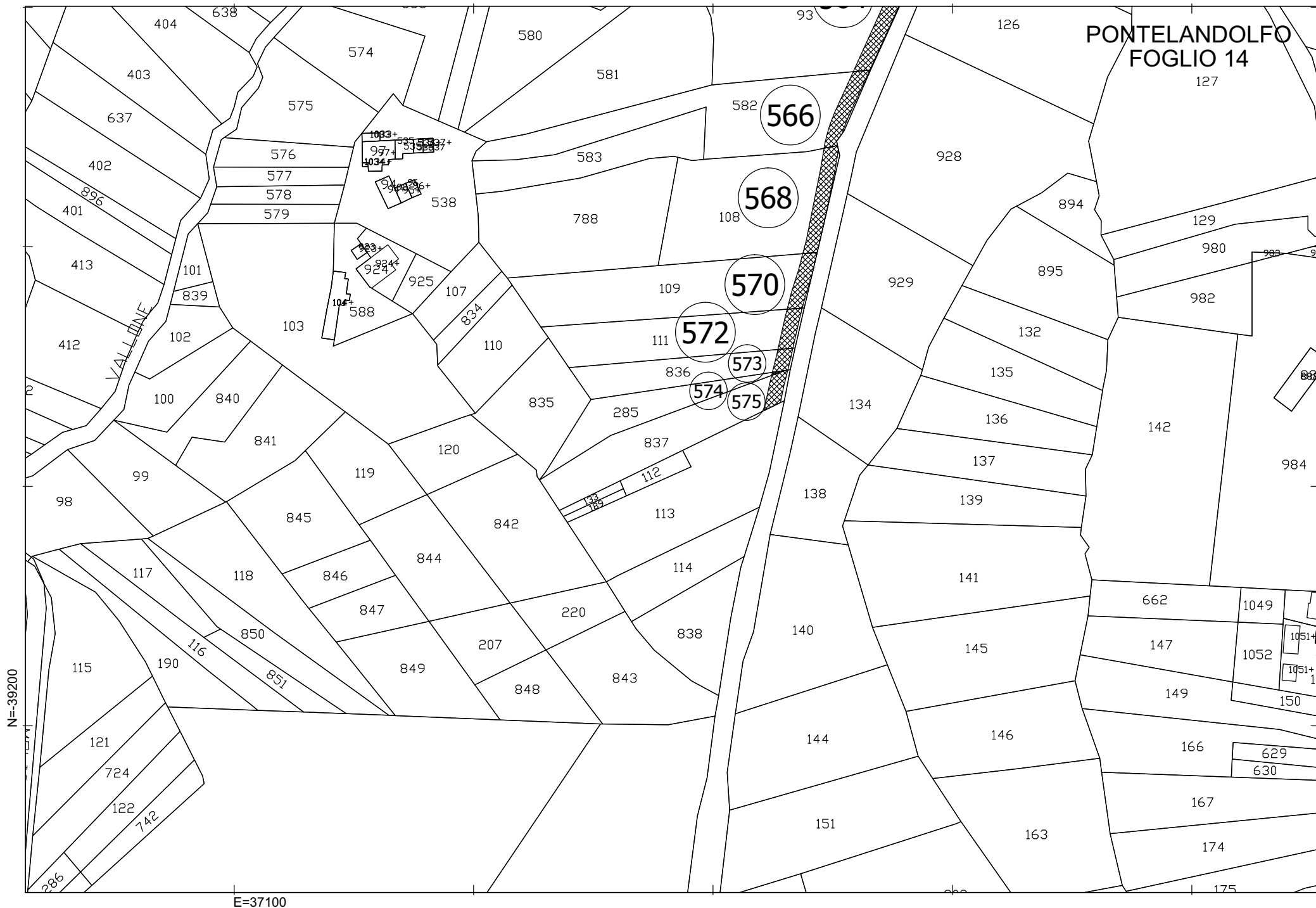
fonte: <http://Borc.regione.campania.it>

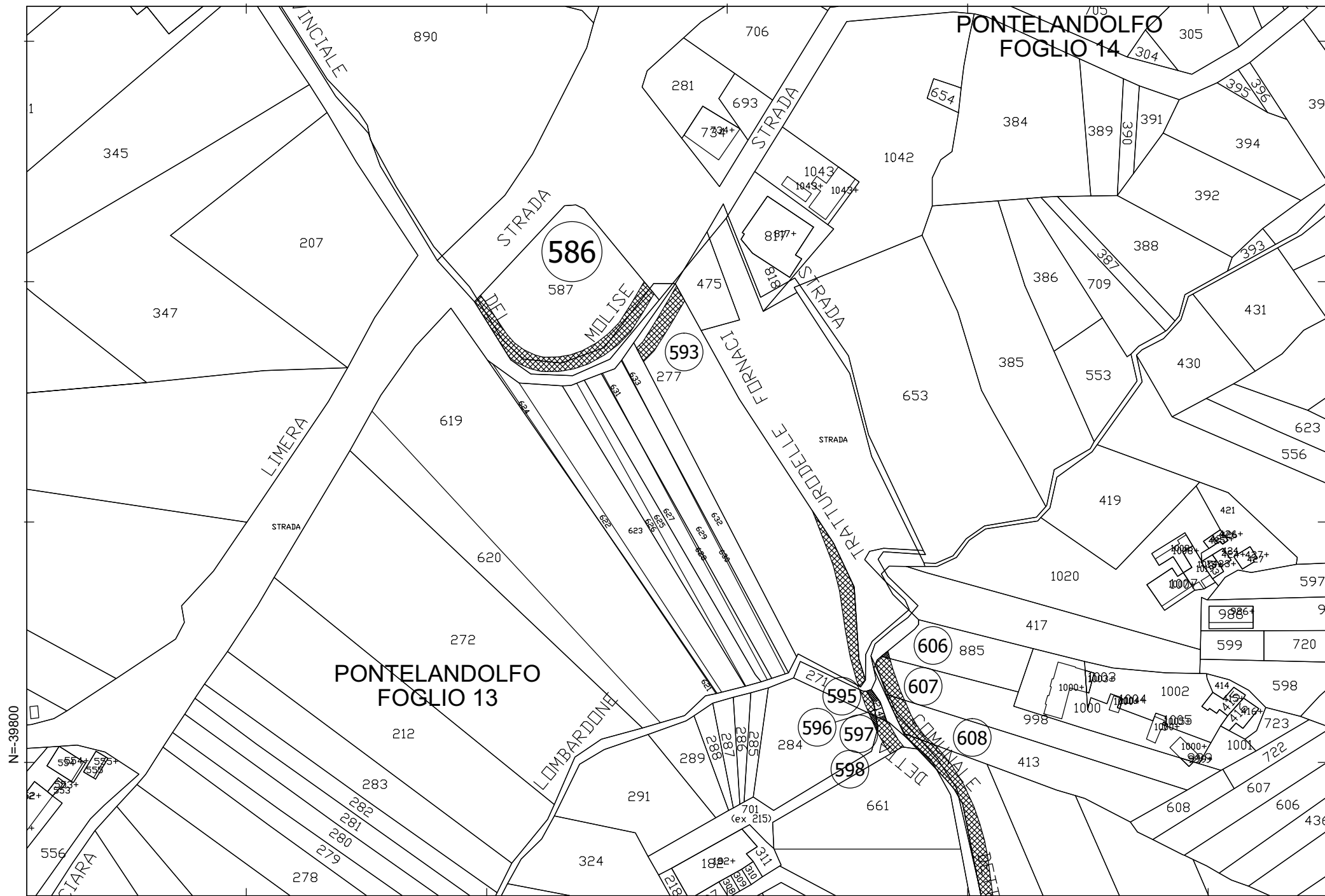


scala 1 : 2.000



PONTELANDOLFO  
FOGLIO 14



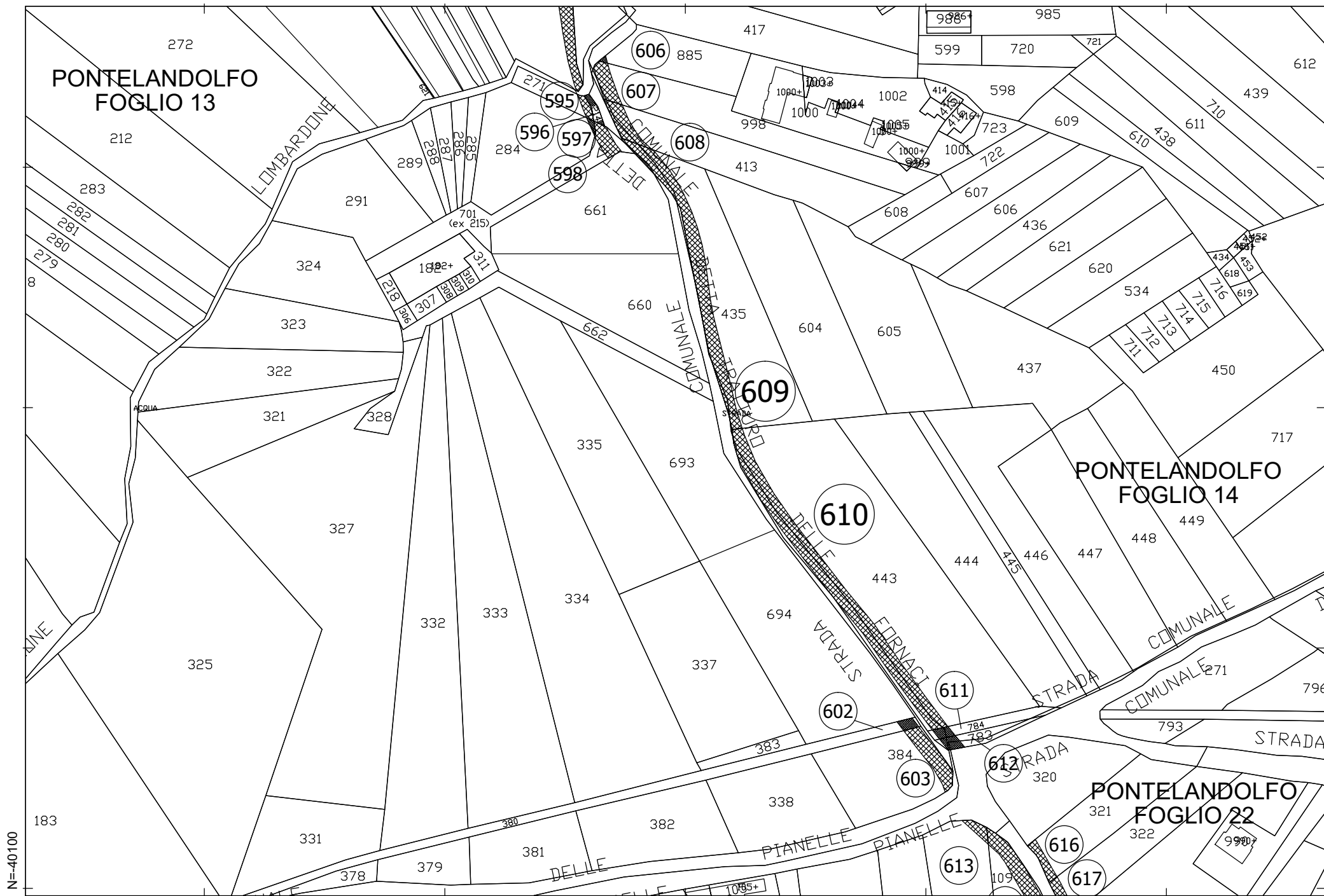


E=37100

fonte: <http://burc.regione.campania.it>



scala 1 : 2.000



N=40100

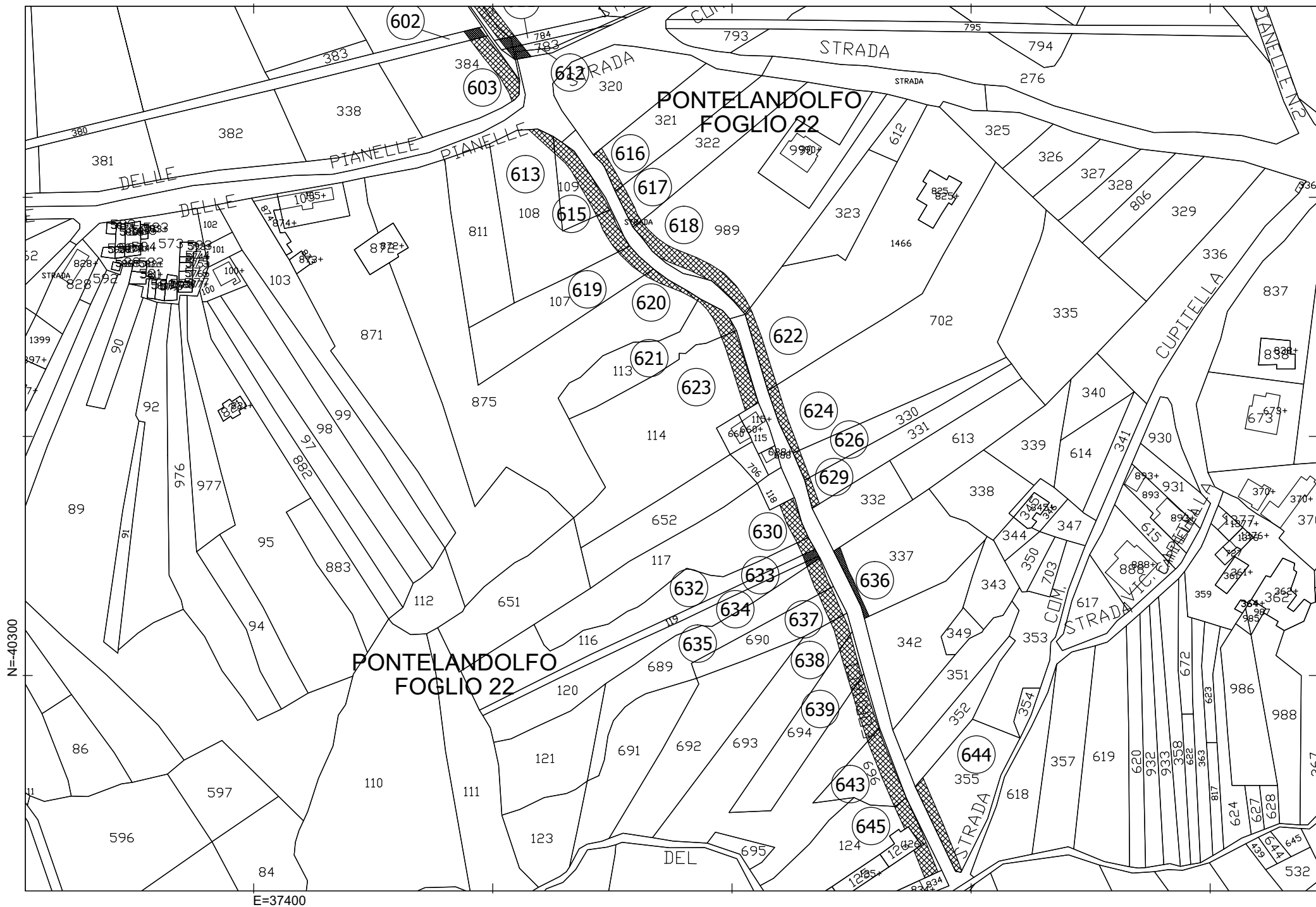
E=37200

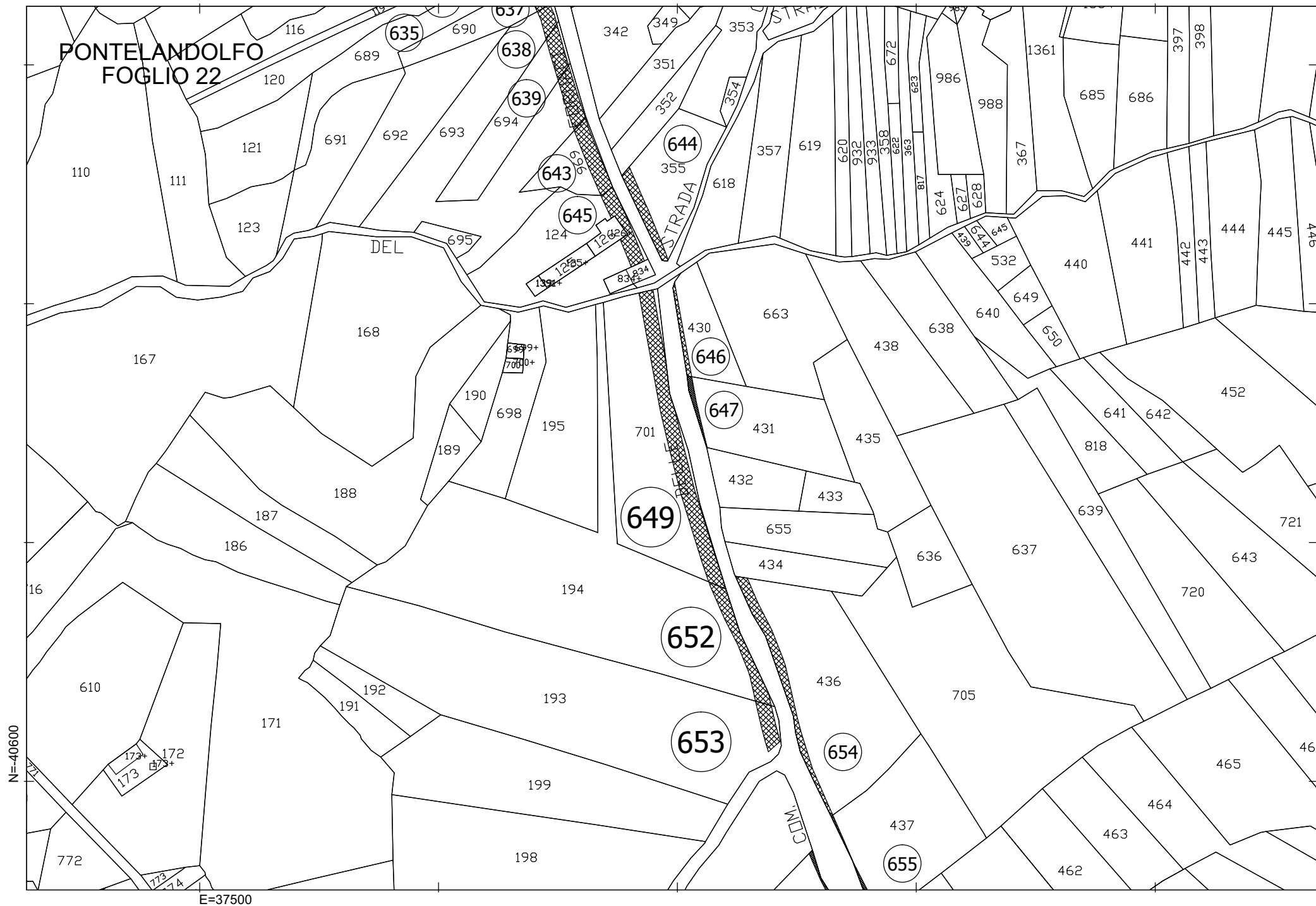
fonte: <http://burc.regione.campania.it>



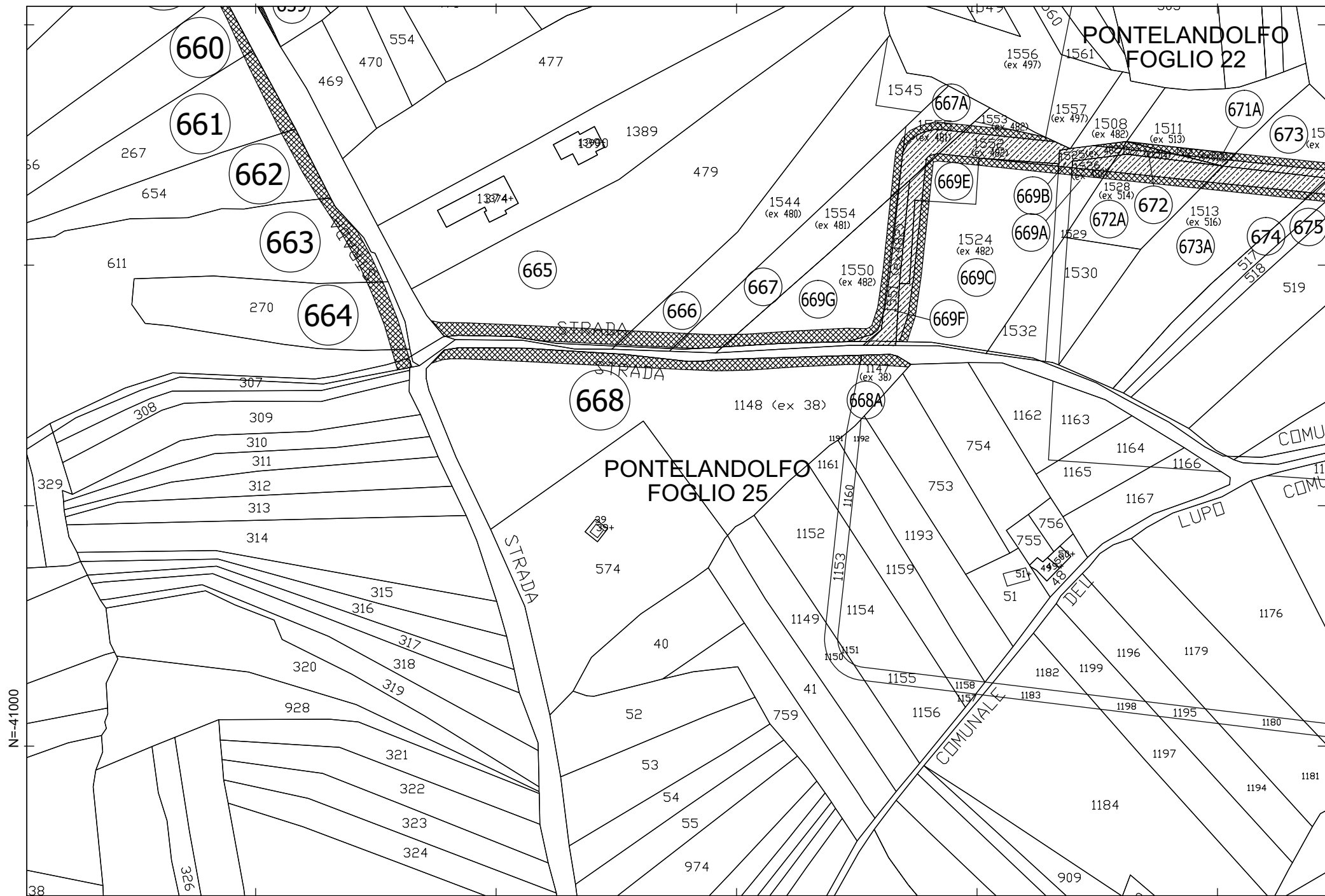
scala 1 : 2.000











N=-41000

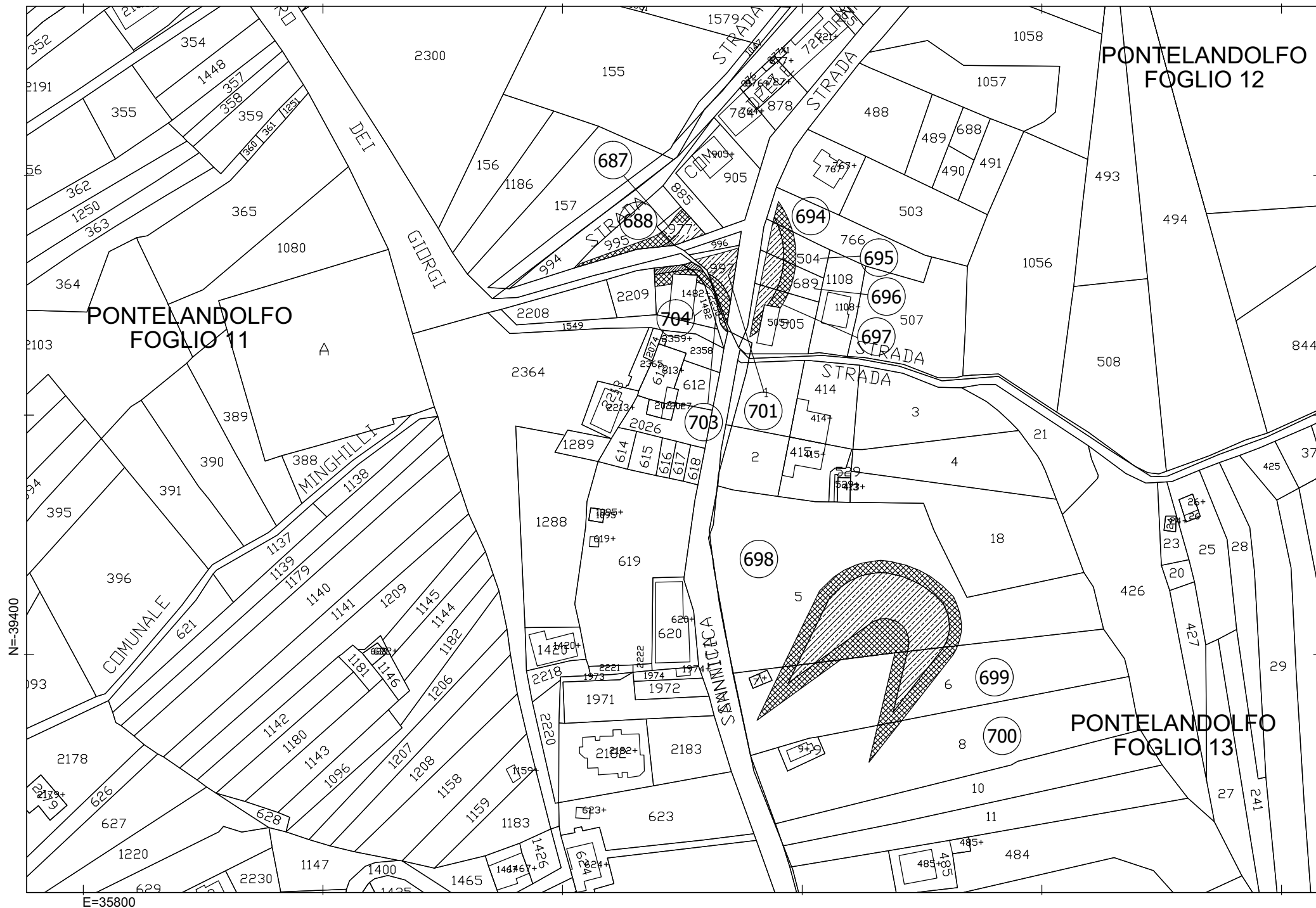
E=37800

fonte: <http://Bucc.regione.campania.it>



scala 1 : 2.000





E=35800

fonte: <http://Birc.regione.campania.it>

scala 1 : 2.000